

Members:

City of WILMINGTON Lead Planning Agency

Town of CAROLINA BEACH

Town of KURE BEACH

Town of WRIGHTSVILLE BEACH

NEW HANOVER County

Town of BELVILLE

Town of LELAND

Town of NAVASSA

BRUNSWICK County

PENDER County

CAPE FEAR Public Transportation Authority

North Carolina BOARD OF TRANSPORTATION

WILMINGTON URBAN AREA Metropolitan Planning Organization

P.O. Box 1810 Wilmington, North Carolina 28402 910.342.2781 910.341.7801 FAX

The mission of the Wilmington MPO is to develop and implement a comprehensive multi-modal transportation plan that supports the existing and future mobility needs and economic vitality of the Wilmington Urban Area. This shall be accomplished by protecting the environment, safe guarding the social equity, improving the quality of life for the citizens of the community, improving the local economy and providing for the safe and efficient mobility throughout the region. This is achieved through the long range transportation planning process which includes a comprehensive, continuous and cooperative approach from citizens and participating members.

Meeting Agenda

Wilmington Urban Area MPO Transportation Advisory Committee

TO: Transportation Advisory Committee Members

FROM: Mike Kozlosky, Executive Director

DATE: November 10, 2011 **SUBJECT:** November 16th Meeting

A meeting of the Wilmington Urban Area MPO Transportation Advisory Committee will be held on **Wednesday**, **November 16th** at 4 pm. The meeting will be held in the **Media Center at Topsail High School at the 245 North St. Johns Road in Hampstead**.

The following is the agenda for the meeting:

- 1) Call to Order
- 2) Public Comment Period
- 3) Presentations
 - a. WMPO Organizational Analysis
- 4) Public Hearing
 - a. Hampstead Bypass Transportation Corridor Official Maps
- 5) New Business
 - a. Resolution Supporting the Filing of the Hampstead Bypass Transportation Corridor Official Maps
 - b. Resolution Adopting Variance Procedures for the Hampstead Bypass Transportation Corridor Official Maps
 - c. Resolution Supporting the "Freedom Roads" Trails Program
 - d. Cancellation of the December TAC meeting
 - e. Adoption of the 2012 Meeting Calendar
- 6) Updates
 - a. City of Wilmington/Wilmington MPO
 - b. Cape Fear Public Transportation Authority
 - c. NCDOT
- 7) Announcements
 - a. Wilmington MPO Bike/Ped meeting- December 8, 2011
- 9) Next Meeting –January 2012

Attachments:

- WMPO Organizational Analysis (<u>www.wmpo.org</u>)
- Hampstead Bypass Transportation Corridor Official Maps

- Resolution Supporting the filing of the Hampstead Bypass Corridor Preservation Maps
- Hampstead Bypass Transportation Corridor Official Map Variance Procedures
- Resolution adopting the Hampstead Bypass Transportation Corridor Official Map Variance Procedures
- Proposed "Freedom Roads" Trail background information Resolution Supporting the "Freedom Roads" Trail Program
- 2012 Wilmington MPO Meeting Calendar
- City of Wilmington/Wilmington MPO Project Update (October)
- NCDOT Project Update



AGENDA ITEM 3A:

WMPO ORGANIZATIONAL ANALYSIS

ATTACHMENTS:

• WMPO ORGANIZATIONAL ANALYSIS (WWW.WMPO.ORG)



AGENDA ITEM 4A:

HAMPSTEAD BYPASS TRANSPORTATION CORRIDOR OFFICIAL MAPS

ATTACHMENTS:

• Hampstead Bypass Transportation Corridor Official Maps

TRANSPORTATION CORRIDOR OFFICIAL MAP PROJECT R-3300

HAMPSTEAD BYPASS

NEW HANOVER & PENDER COUNTIES, NORTH CAROLINA FROM INTERCHANGE WITH US 17 WILMINGTON BYPASS TO EXISTING US 17

INDEX OF SHEETS

DESCRIPTION	SHEETS			
MAP KEY	1 TO 2			
PARCEL INDEX	1 TO 2			
MAPS	1 TO 31			

This map was prepared in accordance with G.S. 136–44.50 Transportation Corridor Official Map Act. The design and right of way limits are preliminary, and are subject to change during development of final plans.



PD BOX 33127
RALEIGH, N.C. 27636
(919) 851-1912
(919) 851-1918 (FAX)
WWW.MULKEYINC.COM

PRELIMINARY PLANS

y\Proj\EH corridor Title.dgn

MAP KEY



TRANSPORTATION CORRIDOR OFFICIAL MAP + MULKEY
ENGINEERS & CONSULTANTS

PD BOX 33127
RALEISH, N.C. 27636
(919) 851-1912
(919) 851-1918 (FAX)
WWW.MULKEYING.COM

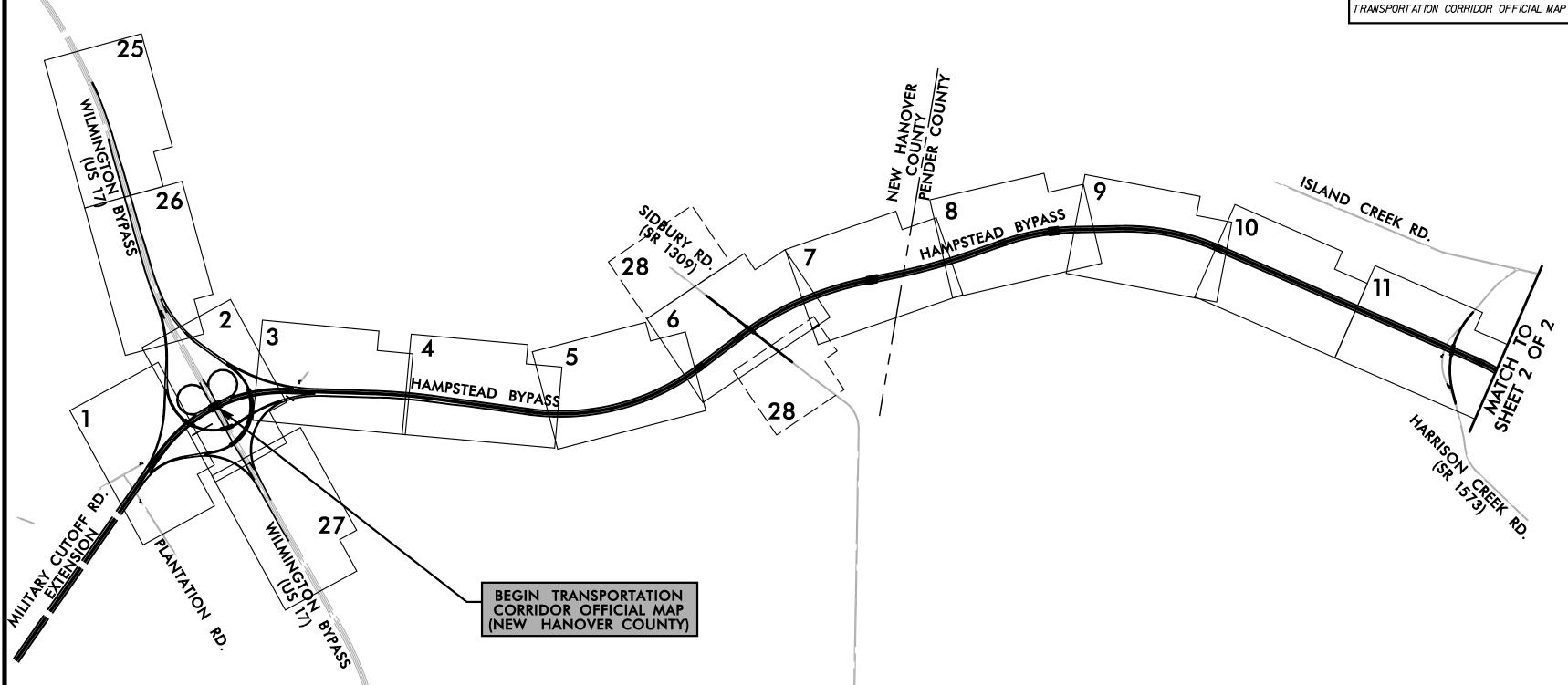
PRELIMINARY PLANS
DO NOT USE FOR CONSTRUCTION

US IT BYPASS OF HAMPSTEAD

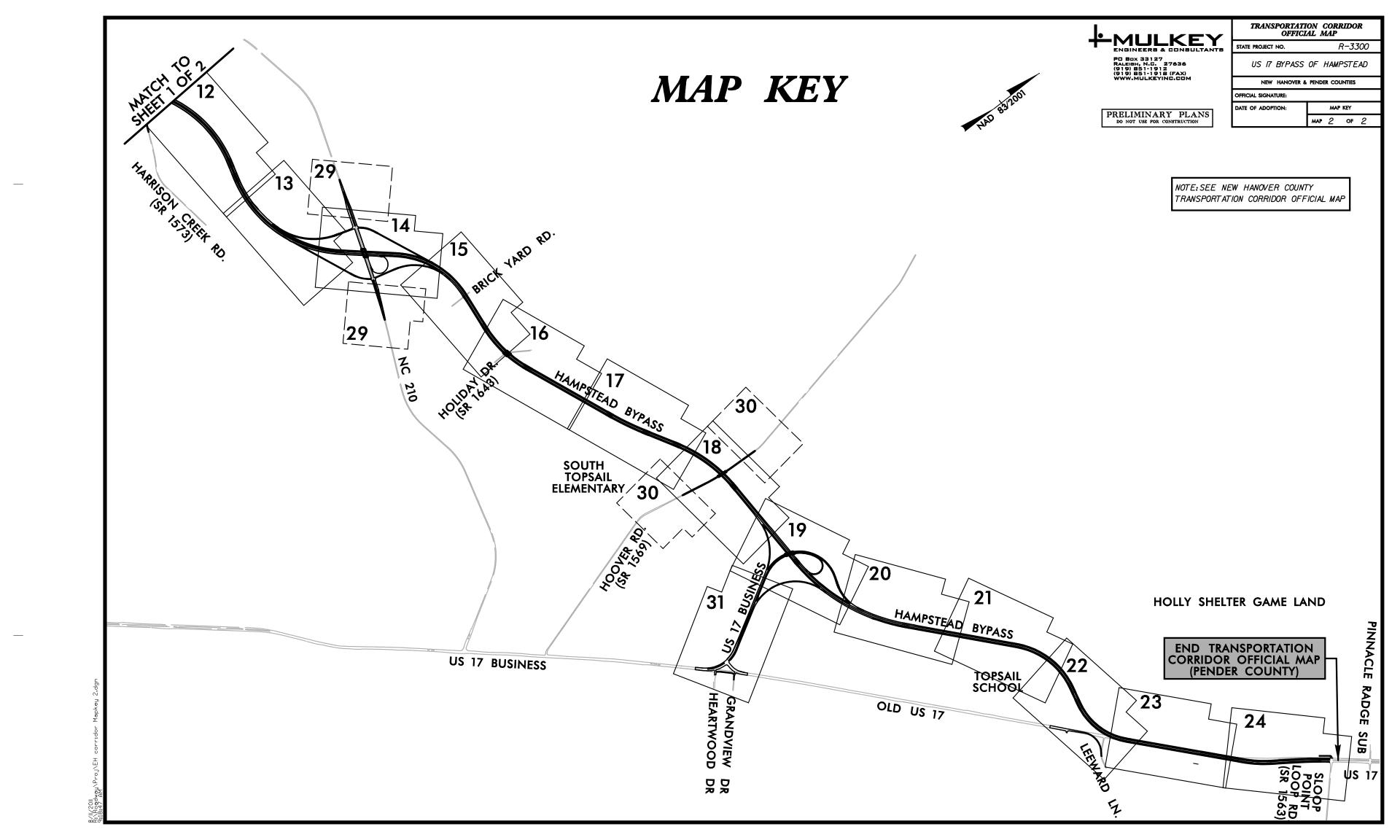
NEW HANOVER & PENDER COUNTIES OFFICIAL SIGNATURE:

DATE OF ADOPTION: MAP KEY MAP / OF 2

NOTE: SEE NEW HANOVER COUNTY



BEGIN TRANSPORTATION CORRIDOR OFFICIAL MAP (NEW HANOVER COUNTY)



PARCEL INDEX



K 33127 H, N.C. 27636 151-1912

DATE OF ADOPTION:

PARCEL INDEX

MAP / OF 2

STATE PROJECT NO.

OFFICIAL SIGNATURE:

TRANSPORTATION CORRIDOR

US 17 BYPASS OF HAMPSTEAD

NEW HANOVER & PENDER COUNTIES

PRELIMINARY PLANS
DO NOT USE FOR CONSTRUCTION

Parcel	Parcel Owner	Deed Book	Page No.	Pin/Parid
50	HANPEN LAND CO LLC	3534	311	3262-21-4435-0000
51	BUYERS BROKERS & CONSULTANTS INC ET AL	3566	139	3262-25-8994-0000
				3272-34-8276-0000
52	CAMERON COMPANY LIMITED PARTNER	910	170	3272-08-2822-0000
53	BFJ PROPERTIES PTNRP	1671	99	3262-99-7019-0000
54	WILLIAM J VANTRAVIS ET AL	916	56	3262-99-9223-0000
55	JULIUS R TONSEND ET AL	1356	307	3263-90-7694-0000
56	WILLIAM J VANTRAVIS ET AL	1624	1	3272-09-3038-0000
57	MARIE P MILLER ET AL	503	6	3272-09-9080-0000
58	GERALD D HARDISON ET AL	3605	125	3272-18-0532-0000
59	D & J PROPERTIES OF HAMPSTEAD LLC	l l	IO INFORM	ATION LISTED
60	CORBETT INDUSTRIES INC	N	IO INFORM	IATION LISTED
61	ISLAND CREEK BAPTIST CHURCH	1	1204	3273-00-2153-0000
62	CORBETT INDUSTRIES INC	352	335	3273-33-1459-0000
63	LAURA SMITH GRADY ET AL	3077	138	3272-09-6119-0000
64	JESSE GRAHAM HAMPTON	1624	1	3272-19-2361-0000
65	LAURA L GRADY ET AL	3946	149	3272-19-2146-0000
66	MARIE P MILLER ET AL	503	6	3272-09-9080-0000
67	PETER ANDREW LAWENCE	2982	344	3272-18-1997-0000
68	LESTER SHUFORD	1491	282	3272-18-4909-0000
69	GERALD D JR & HARDISO HARDISON	1446	270	3273-50-0693-0000
70	GERALD HARDISON JR ET AL	3468	264	3273-61-9426-0000
71	GERALD D JR & HARDISO HARDISON	1446	270	3273-71-1319-0000
72	J & J PROPERTY INVESTMENTS LLC	2380	318	3273-71-1313-0000
73	JEREMIAH BASCOM REEVES	3586	191	3273-71-4521-0000
/3	JEREIWIAH BASCOW REEVES	3380	191	3273-71-4321-0000
74	JERRY ERNEST PARKER ET AL	3212	76	3273-71-3443-0000
74 75		2953		
	CLOVERLEAF ESTATES LLC		128	3273-71-6131-0000
76	NOELLE HOLDINGS LLC	3847	147	3273-70-8929-0000
77	GERALD S HAWTHORNE	1507	105	3273-81-0218-0000
78	LANID WHITTY	1042	258	3273-80-2503-0000
79	GRETEL RENEE GRIFFITH	1092	13	3273-81-2095-0000
80	PAUL E HOLT	3074	302	3273-81-6076-0000
81	MARTIN J EVANS ET AL	1514	207	3273-81-8023-0000
82	W D STORCKS ET AL	429	187	3273-90-0914-0000
83	EFFIE BELL	330	512	3273-90-2805-0000
84	RICHARD H LEWIS ET AL	2284	124	3273-90-1463-0000
85	SUSAN D LORUSSO	3645	123	3273-90-5340-0000
86	LOFTIN A MCCULLEN SR ET AL	570	188	3273-51-8982-0000
87	CARSON HENRY SMITH ET AL	952	347	3273-62-1488-0000
88	KEITH J KING ET AL	3305	155	3273-62-5186-0000
89	DAVID RICHARTZ ET AL	3669	110	3273-62-7079-0000
90	RONNIE DUANE ADAMS ET AL	3237	97	3273-72-1020-0000
91	JOHNIE C GARRASON ET AL	2158	153	3273-82-6849-0000
92	JOHNIE C GARRASON ET AL	1913	338	3273-81-1640-0000
93	JIMMY MELVIN BURNS ET AL	3061	114	3273-81-2718-0000
94	JOHN B SOTO ET AL	3308	99	3273-81-4635-0000
95	FRANCIS MELVIN REDDY	3246	241	3273-81-5577-0000
96	JOSH M BLANTON ET AL	3474	70	3273-81-7427-0000
97	AMANDA B WHITLEY	3359	69	3273-81-8389-0000
98	REBECCA F DRISH ET AL	3359	44	3273-91-0268-0000
99	DRESTON C KING III ET AI	1/102	27/	2272-01-7055-0000

1492

84

551

274 3273-91-7055-0000

3283-03-3089-0000

Dorool	Downey Owner	Dood Dook	Dogo No	Din /David
Parcel	Parcel Owner	Deed Book	-	Pin/Parid
101	MICHAEL R DESHAIES	2231	39	3283-03-9320-0000
102	JUDY LORRAIN PRIDGEN ET AL	3812	292	3283-03-7190-0000
103	JAMES A STRICKLAND ET AL	559	60	3283-02-8862-0000
104	PAMELA STOCKS WARNER	2952	322	3283-13-4049-0000
105	PAMELA STOCKS WARNER	2952	322	3283-12-2875-0000
106	RANDY W APONTE ET AL	970	114	3283-12-8857-0000
107 108	FRANK GOVERNALE ET AL	3341	1	3283-22-0985-0000
	NUMBER NOT USED	2001		2202 22 2070 0000
109 110	PASTOR DENNIS J TRUSTEE ET AL MAUREEN C MAUS	2991 3007	57 147	3283-22-2879-0000 3283-22-2698-0000
111	BARBARA J ROBERTS	938	139	3283-22-2098-0000
112	JAMES PAUL CAIN JR ET AL	854	244	3283-22-5814-0000
113	LOTS N LAND INC	501	28	3283-22-3814-0000
114	JOHN W HONEYCUTT ET AL	1660	161	3283-23-9038-0000
115	JOHN W & DEBORAH S HONEYCUTT	2018	109	3283-22-7671-0000
116	LOTS N LAND INC	501	28	3283-33-0288-0000
117	LOTS N LAND INC	501	28	3283-33-1347-0000
118	LANCE MICHAEL PHELAN ET AL	2079	224	3283-33-1347-0000
119	JASON W SMITH ET AL	3904	1	3283-33-8845-0000
120	LANCE MICHAEL & MISTY B PHELAN ET AL	1472	21	3283-32-8820-0000
121	MICHAEL M SPAHR	950	235	3283-43-0742-0000
122	ELIZABETH ANN MOBLEY	886	267	3283-43-0244-0000
123	MICHAEL M SPAHR	1054	14	3283-43-3801-0000
124	MICHAEL MILLARD SPAHR	1708	285	3283-43-1414-0000
125	JOSHUA DYLAN PENNINGTON ET AL	1896	319	3283-43-3306-0000
123	JOSHON BIB IN PENNINGTON ET AL	1815	310	3283-43-5198-0000
126	RALPH S PENNINGTON ET AL	2013	23	3283-53-0644-0000
127	RALPH S PENNINGTON ET AL	2079	185	3283-54-4443-0000
128	HARRY M SAGE	3021	313	3283-64-2542-0000
129	PATRICK W ADAMS	1370	123	3283-63-3919-0000
130	NORMA C MOORE	N	IO INFORM	ATION LISTED
131	NORMA C MOORE	1297	317	3283-74-6473-0000
132	GREGORY K BECK ET AL	2953	183	3283-74-7821-0000
133	MARY SANDERS SPILLER TRUSTEE	2917	303	3283-85-2673-0000
134	ERNEST DEVON BRYANT JR ET AL	539	90	3283-86-7613-000L
135	NUMBER NOT USED	-	-	-
136	ELAINE SPILLER BROWN	1584	98	3283-85-9396-0000
137	DANNY MILTON RAMBEAUT ET AL	3051	87	3283-85-9173-0000
138	PENSCO TRUST CO CUSTODIAN NAT SMITH	3820	226	3283-84-9810-0000
139	THOMAS F SHINGLETON ET AL	602	222	3283-84-8588-0000
140	SANDRA KAY POWELL	2340	88	3283-84-7450-0000
141	MARY SANDERS SPILLER TRUSTEE	2917	305	3283-96-3793-0000
142	TOM BROWN ET AL	1562	228	3283-96-4339-0000
143	RACHEL P GAINES	1646	234	3283-96-4149-0000
144	THOMAS ELLSWORTH MCFEE ET AL	670	199	3283-95-4965-0000
145	MICHAEL G NADEAU	1491	4	3283-95-6698-0000
146	JOHN W NESTER ET AL	2872	220	3283-93-8856-0000
147	MARK D KING ET AL	1004	275	3283-94-1534-0000
148	HERMANN J BARANOWSKI ET AL	834	34	3283-94-1309-0000
149	MICHAEL G NADEAU ET AL	1507	158	3293-05-7356-0000
150	PENDER PTNR LLC	3462	98	3293-06-9673-0000
		1218	151	3293-14-6106-0000
151	MICHAEL G NADEAU ET AL	1507	158	3293-24-1885-0000

el Index.dgn	
idor Parce	
oJ∖EH corr	
oadway∖Pr	
ØØ\CLIENT\	
:\2011\2011050.00\CLIENT\R	
201 20 Ject 20 Ject	
<u> </u>	

Parcel

20

23

24

25

26

33

34

35

37

40

47

41

Parcel Owner

HANOVER LAND LLC

EDWARD C DRAPALA

EDWARD C DRAPALA

CHARLES MAINLAND

ETTA P WILSON HRS

JOHN MAFFETORE

OUT ISLAND LLC

LENIER E DENISE W FURR

STEVEN MARILYN J GALE

KENNETH WAYNE BARROW

TEX ALLEN JUNE C ANDERSON

RICHARD W EASON ET AL

CHARILIE M BULLOCK TRUST

WAYNE J JR & GAIL BOWEN WATKINS

NC DEPT OF TRANSPORTATION

NC DEPT OF TRANSPORTATION

BILLIE JEAN PERRY SCHAEFFER

ALEJANDRO CUARTO ILINAS

SIDBURY LAND & TIMBER LLC

SIDBURY LAND & TIMBER LLC

MARY E PHILLIPS LIFE ESTATE

RICHARD O NANCY L PARROTT

CHARLES L MARTHA P BRYANT

RONALD HELEN ENGEL FAMILY TR

ROGER G REGINA VAN DE BERG

CATHERINE C FULLERTON

ROBERT WALTMAN HEIRS

I W MAMIE L COVIL

R B FLORITA L HUNT

HANPEN LAND CO LLC

HANPEN LAND CO LLC

CAROL D HUNT

FJH LLC

EWELL DALTON III JANET HAMMOND SCALES

CORBETT PACKAGE CO

WCM ENTERPRISES LLC

SIDBURY FARMS LLC

SIDBURY FARMS LLC

CONG VU PHAM

WALTER A CORBETT SR HEIRS ET AL

DIANE THI MINH CHAU TA

JEFFREY SCOTT DAVIS

ELEANOR GAIL BOZIK

ELEANOR GAIL BOZIK

KAY A LEE

DENNIS R VIRGINIA G SMITH

MARGARET M LANGLEY HRS

MARK F PATRICIA T HOLLIFIELD

GREGORY S MARY E SHORTELL

Deed Book Page No.

236

372

221

1889

330

2208

877

526

716

37

598

793

107

705

776

1541

560

45

1541

375

580

1237

850

367

835

845

714

711

1491

576

150

1210

310

191

769

2314

474

1049

1054

4736

1370

2032

4453

9912

1411

5533

1897

1050

4549

5484

5034

1104

4097

1190

9908

5537

5523

2089

5034

5523

2770

3099

5503

5460

3099

1307

4650

5351

5351

2235

4526

5291

2990

5524

5291

1257

5284

2193

4221

1498

9912

5303

4396

1288

5441

1475

5352

NEW HANOVER / PENDER COUNTY LINE

5352

Pin/Parid

R02800-004-031-000

R02700-001-015-000

R02800-001-004-000

R02800-001-005-000

R02700-001-016-000

R02800-001-003-000

R02700-001-035-000

R02700-001-036-000

R02700-001-037-000

R02800-001-002-000

R02800-001-046-000

R02700-001-041-000

R02700-001-040-000

R02700-001-039-001

R02700-001-039-000

R02700-001-039-002

R02700-001-038-000

R02800-001-001-000

R02800-001-086-000

R02700-001-042-000

R02800-001-001-000 R02800-001-001-002

R01900-002-019-000

R02800-001-085-000

R02700-001-049-000

R01900-002-<u>018-000</u>

R02700-001-044-000

R02700-001-043-000

R02800-001-084-000

R02000-004-006-000

R02800-001-141-000

R02000-004-007-000

R02000-004-003-000

R02000-004-004-000

R02000-004-005-000 R02000-004-004-003

R02000-004-004-004

R02000-003-008-000

R02000-001-030-000

R02000-001-029-000

R02000-001-041-000

R02000-001-027-000

R02000-001-028-000

R02000-002-002-006

R02000-002-002-000

R02000-002-002-001

R02000-002-002-002

R02000-002-001-000

R01300-001-001-002

R01300-001-001-001

R01300-001-027-000

R01300-001-003-000

PRESTON C KING III ET AL

100 FRANK RAYMOND KRYNICK ET AL

PARCEL INDEX

	1			
Parcel	Parcel Owner	Deed Book	Page No.	Pin/Parid
152	PRD PROPERTIES LLC	3252	352	3293-36-1200-0000
153	EDGEHILL PROPERTIES LLC	3112	311	3293-36-9546-0000
154	CAROLINA POWER & LIGHT COMPANY	786	321	3293-55-2763-0000
155	EDGEHILL PROPERTIES LLC	3112	311	3293-47-6322-0000
156	EDGEHILL PROPERTIES LLC	3112	311	3293-56-5116-0000
157	JAMESTOWN PENDER COMMERCIAL LP	3085	180	3294-60-6544-0000
158	JAMESTOWN PENDER COMMERCIAL LP	3085	186	3293-67-5211-0000
		3169	220	3293-77-4609-0000
		454	138	3293-87-2994-0000
159	PENDER CNTY BOARD OF EDUCATION	1522	254	3293-88-6360-0000
160	JAMESTOWN PENDER COMMERCIAL LP	3085	186	4203-09-0309-0000
161	JAMESTOWN PENDER COMMERCIAL LP	3085	186	4203-09-0309-0000
162	CAROLINE S BALDWIN	510	56	4203-18-3935-0000
163	J L MORRIS ENTERPRISES	2643	81	4204-00-6476-0000
		958	208	4203-19-5709-0000
164	J L MORRIS ENTERPRISES	1158	23	4203-19-5893-0000
165	COASTAL MINI SOTRAGE OF CAPE FEAR LLC	3476	264	4203-19-6981-0000
166	CAISON DR PROPERTIES LLC	3695	161	4204-10-9252-0000
167	CARY BURTON	590	249	4203-28-0853-0000
168	PATRICIA W GREEN	3623	3	4203-19-8434-0000
169	HAMPSTEAD INVESTORS LLC A NC LTD LIABILITY	1829	272	4203-29-4485-0000
170	CAISON DR PROPERTIES LLC	3695	161	4204-20-6843-0000
171	WEATHERSBEE PROPERTIES LLC	1347	26	4204-20-8253-0000
172	IBIS LAND MANAGEMENT LLC	1485	335	4204-21-9305-0000
173	BELVEDERE UNILITY CO	697	289	4204-30-1603-0000
174	PENSCO TRUST CO FBO JEFF J BEAUDION BEIEW	3742	285	4204-31-3648-0000
175	COUNTRY CLUB ROAD ASSEMBLAGE LLC	3269	90	4204-30-4979-0000
176	F JOSEPH BISHOP GOSSMAN	771	155	4204-42-0146-0000
177	PATRICIA W GREEN	3623	3	4204-41-0458-0000
178	PRATISHTHA GARG	1443	347	4204-41-2676-0000
179	PENDER LAND HOLDINGS INC	2407	219	4204-41-7997-0000
173	TENDER BUND HOLDINGS INC	714	41	4204-42-6632-0000
180	TOPSAIL BAPTIST CHURCH	713	67	4204-42-8736-0000
181	PENDER MARINA HOLDINGS	2885	305	4204-52-2665-0000
182	SUE ANN NORTHROP AVERY	2530	230	4204-52-6897-0000
183	MARY CATHERINE NORTHROP ET AL	2523	101	4204-63-0145-0000
184	NUMBER NOT USED	-	-	-
104	NOMBER NOT OSED			4204-63-3411-0000
185	JOSEPH J SMITH JR ET AL	3587	23	4204-63-5656-0000
186	PINNACLE RIDGE HOA INC	3571	261	4204-55-8281-0000
187	IVON D ROHRER JR PROPERTIES LLC ET AL	2622	115	4204-64-4115-0000
188	LABRENDA HURST HAYNES ET AL	1015	299	3293-34-3442-0000
189				
	MICHAEL G NADEAU ET AL	836	15	3293-23-7415-0000
190	FRANCES A COLEMAN FRANCIS C FARLEY ET AL	2410	88 265	3293-33-4382-0000
191 192		707	265	3293-32-3657-0000
	DOLLAR PROPERTIES THREE LLC	2679	143	3293-32-9842-0000
193	KRIS M JOHNSON ET AL	1013	40	3293-32-2321-0000
104	MBD HOLDINGS LLC	2604	140	3293-32-2196-0000
194	MBD HOLDINGS LLC	2694	140	3293-32-1140-0000
195	S&R GRANDVIEW LLC	3097	87 201	3293-42-0241-0000
196	DIANA HOWARD	666	201	3293-32-8013-0000
197	LEO J URBAN ET AL	2401	156	3293-31-7924-0000

Parcel	Parcel Owner	Deed Book	Page No.	Pin/Parid
198	SHYAM L GARG ET AL	798	230	3293-31-6823-0000
199	MICHAEL G NADEAU ET AL	1748	148	3293-31-5701-0000
200	HAMPSTEAD BUILDINGS INC	3112	141	3293-31-4612-0000
201	HAMPSTEAD VOLUNTEER FIRE DEPT	691	175	3293-31-3511-0000



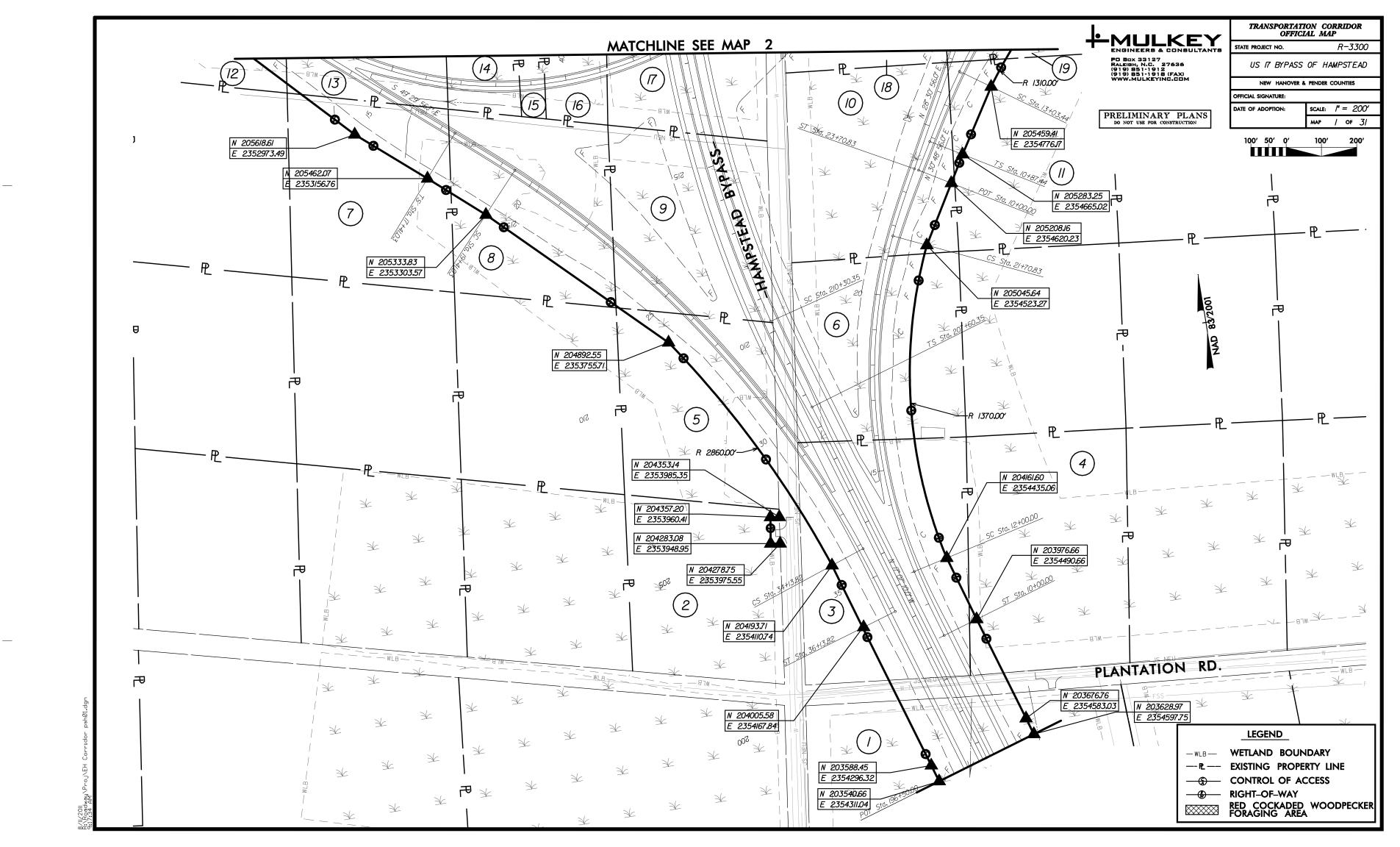
PO Box 33127
RALEIGH, N.C. 27636
(919) 851-1912
(919) 851-1918 (FAX)
WWW.MULKEYING.COM

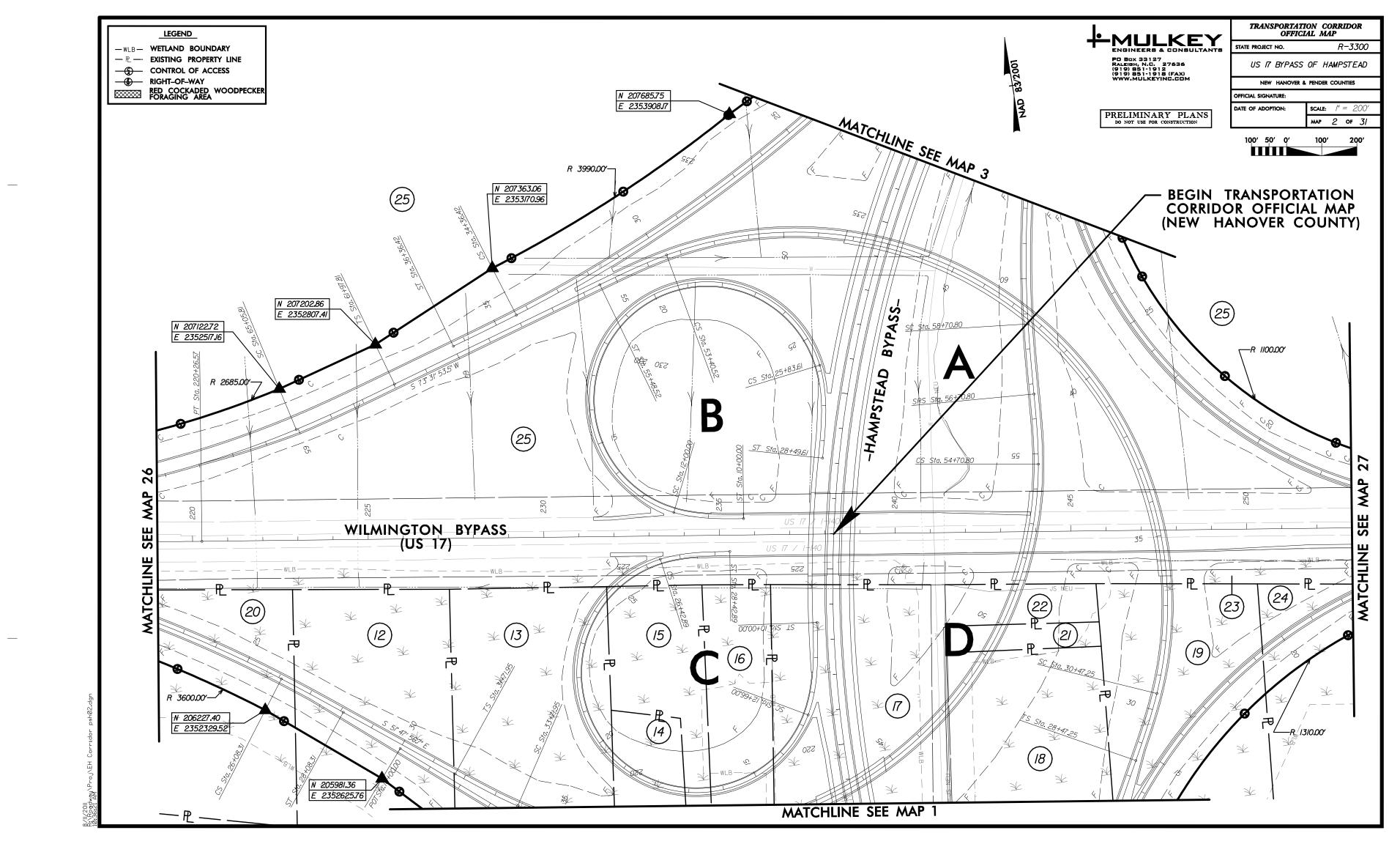
STATE PROJECT NO. US 17 BYPASS OF HAMPSTEAD NEW HANOVER & PENDER COUNTIES DATE OF ADOPTION:

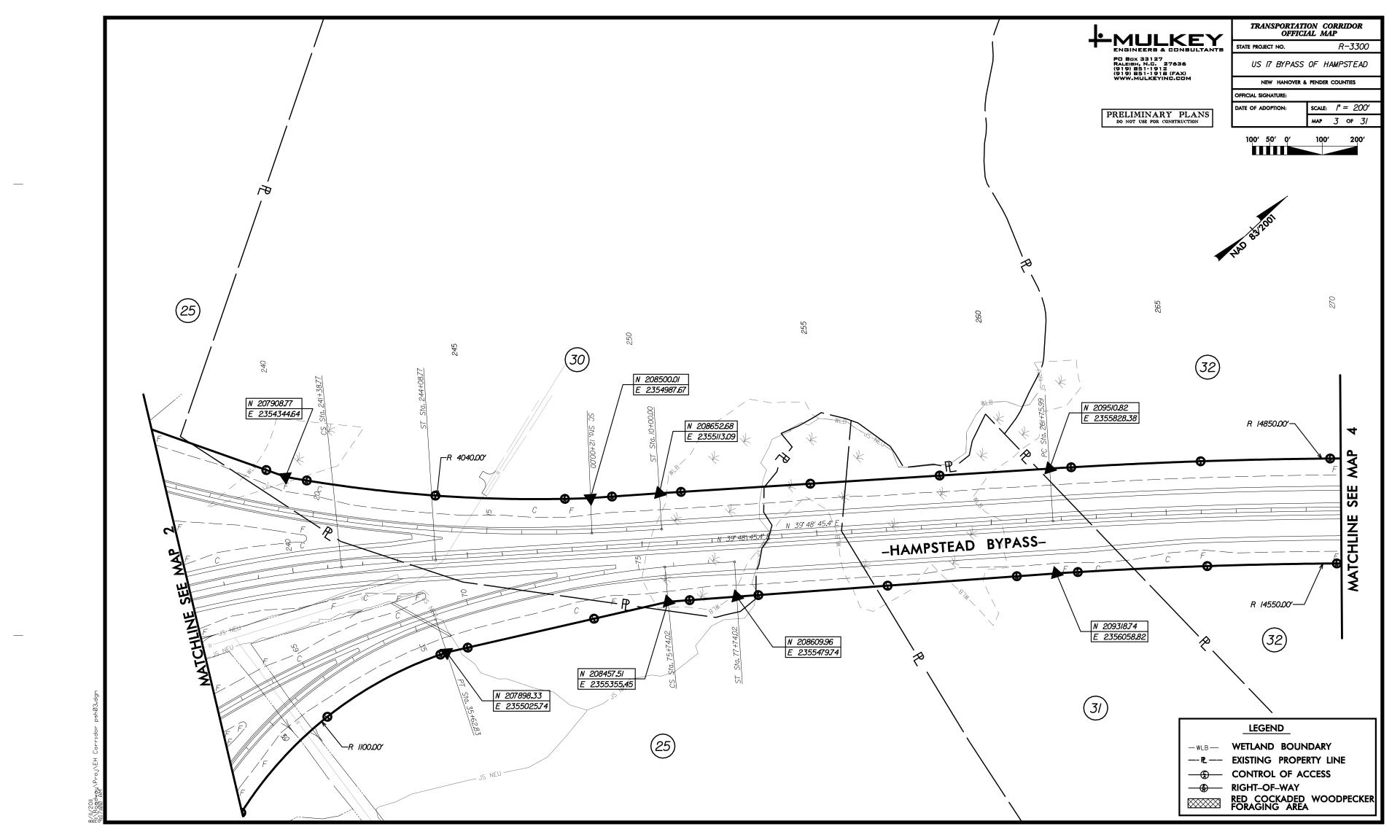
TRANSPORTATION CORRIDOR OFFICIAL MAP

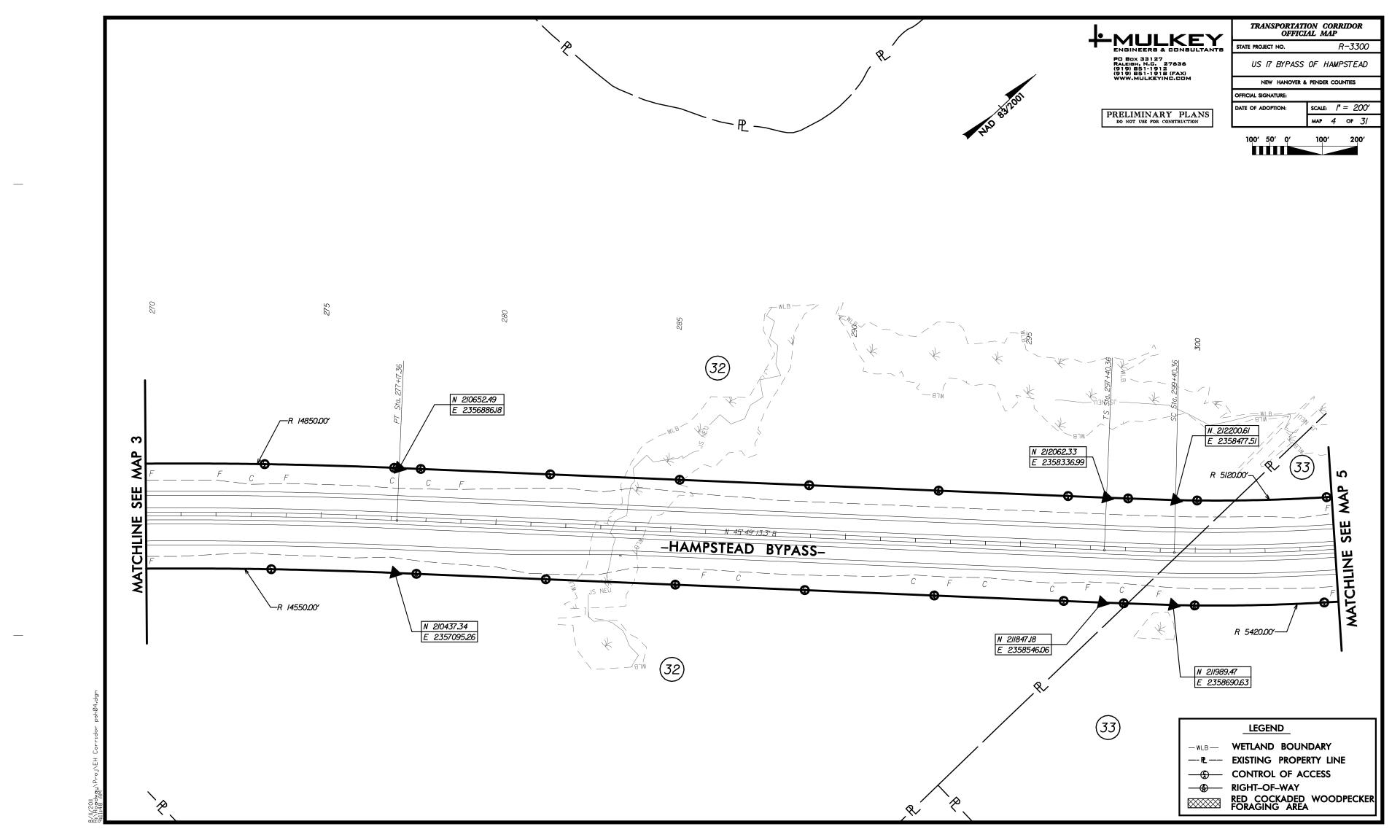
PRELIMINARY PLANS
DO NOT USE FOR CONSTRUCTION

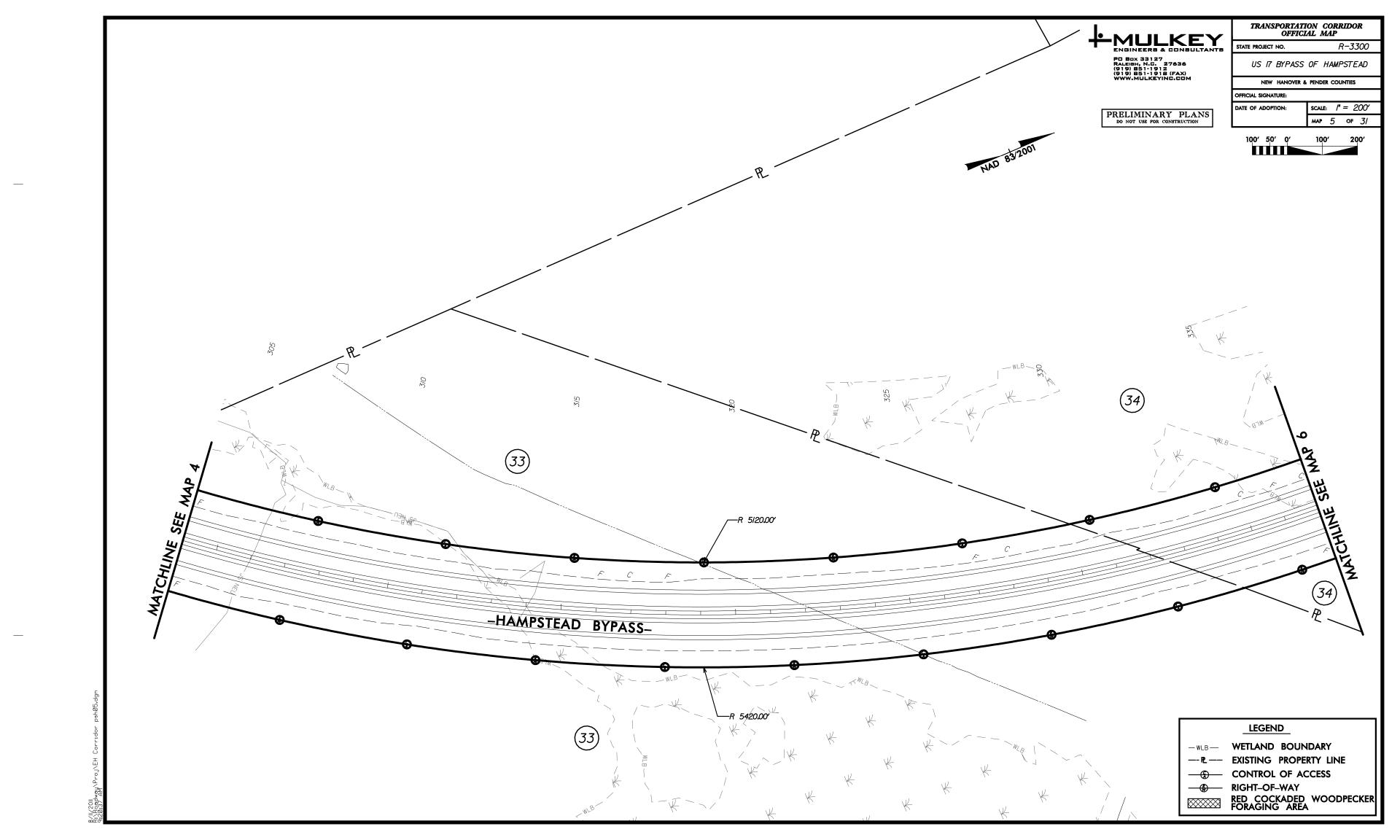
PARCEL INDEX MAP 2 OF 2

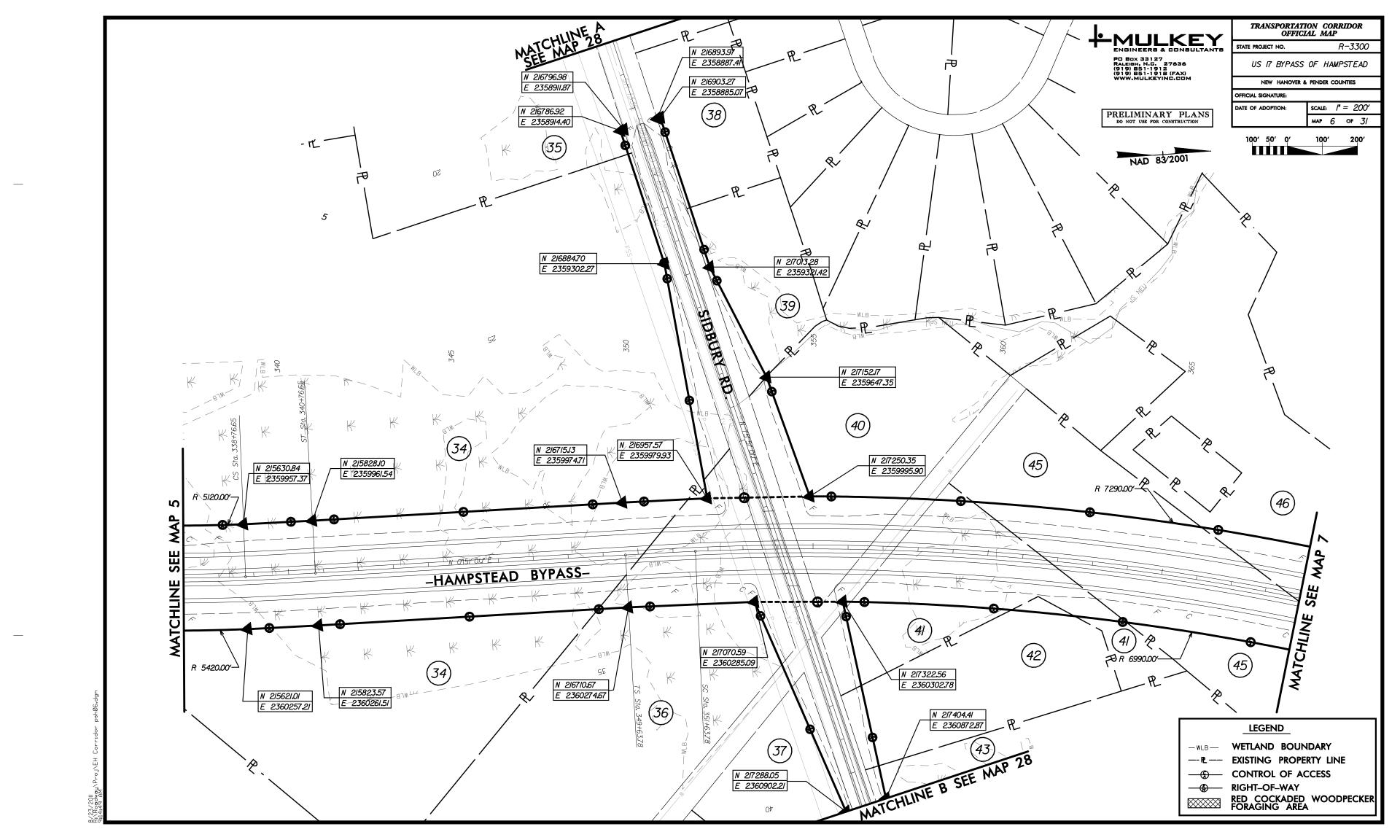


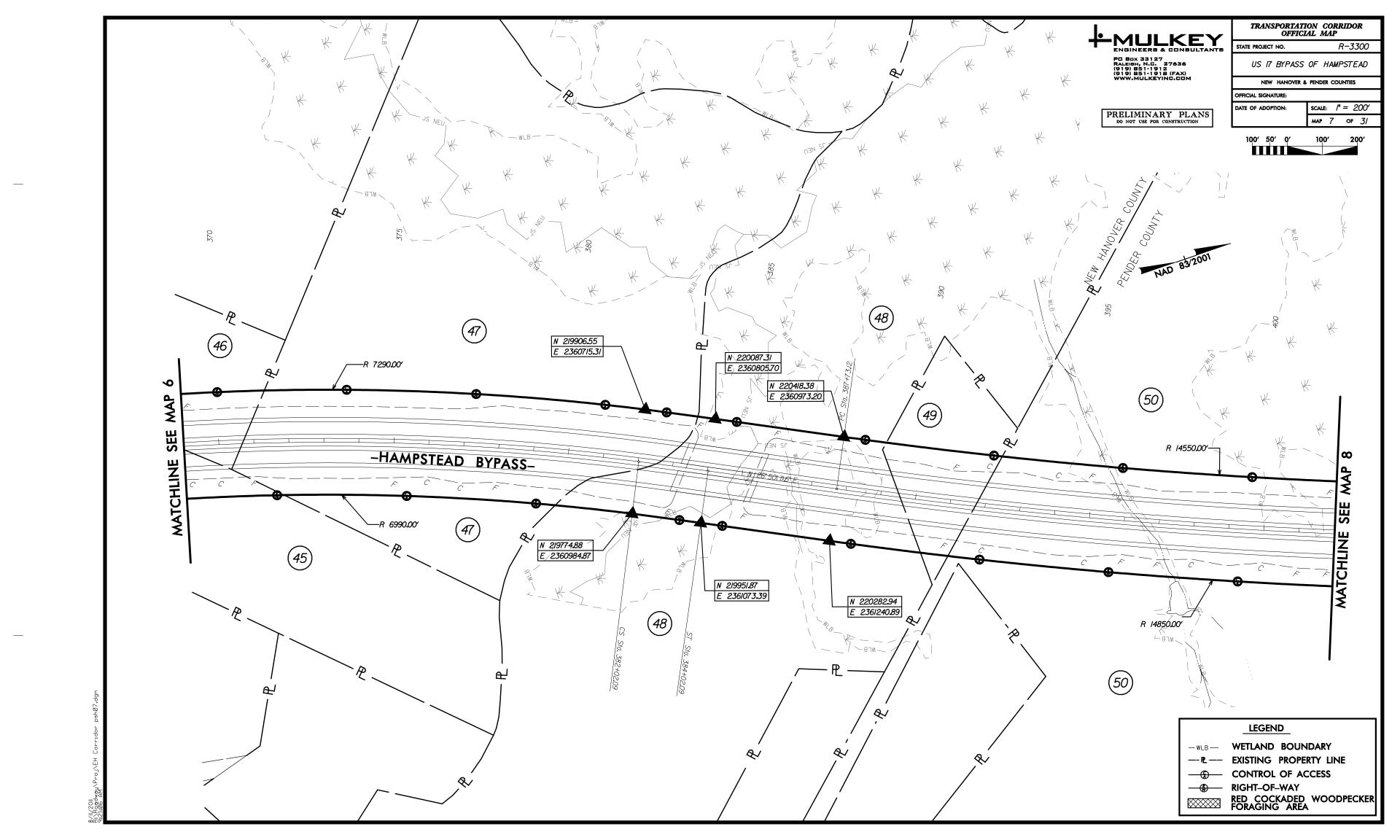


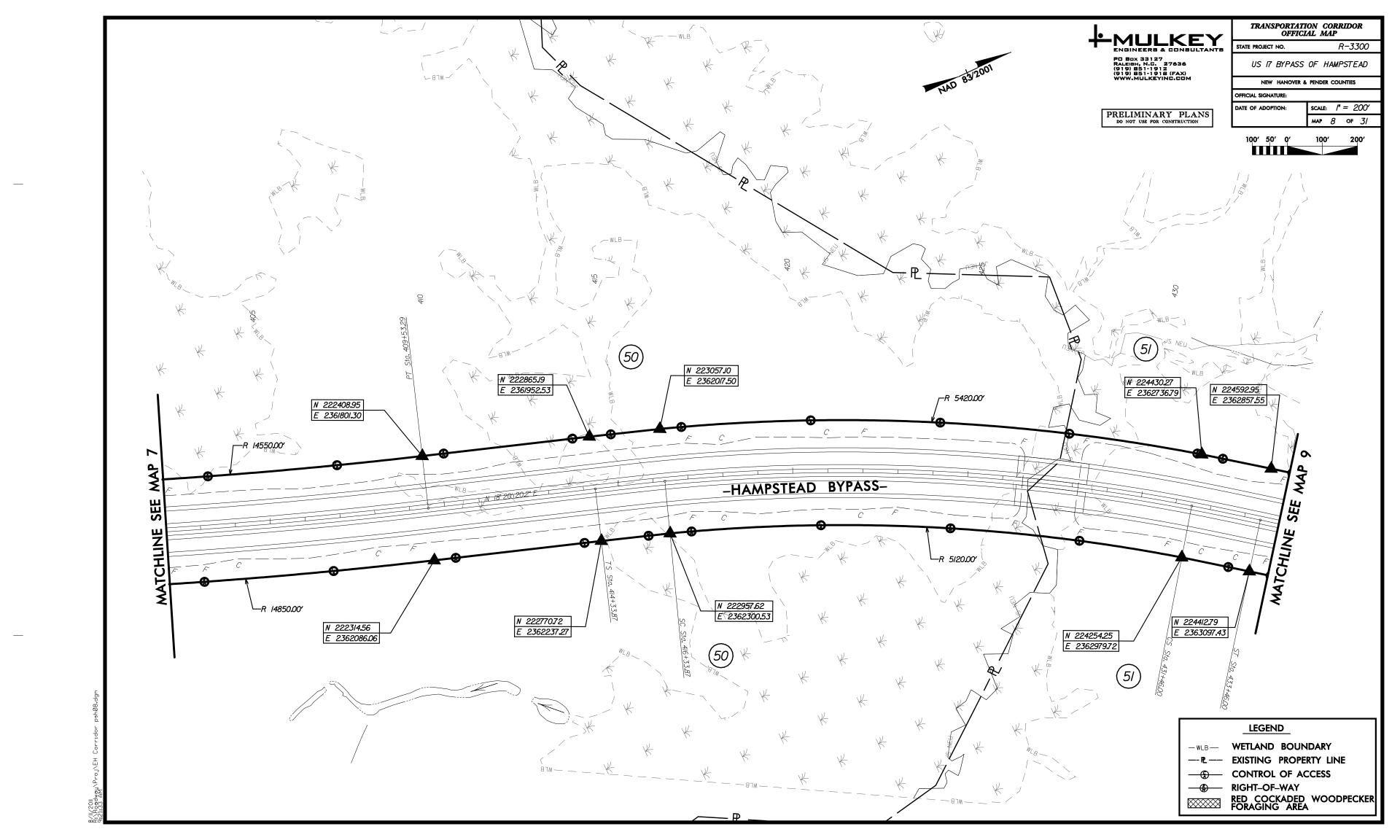


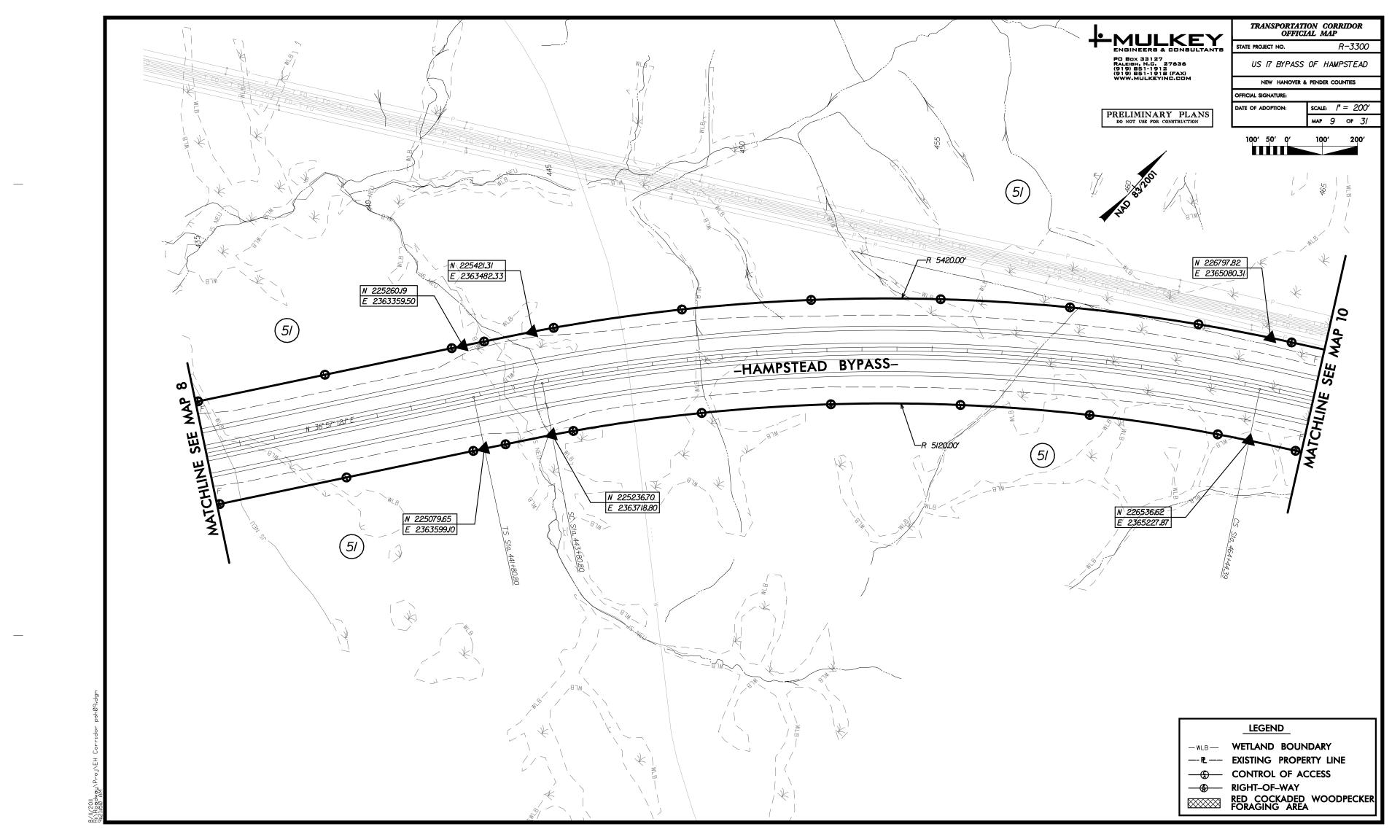


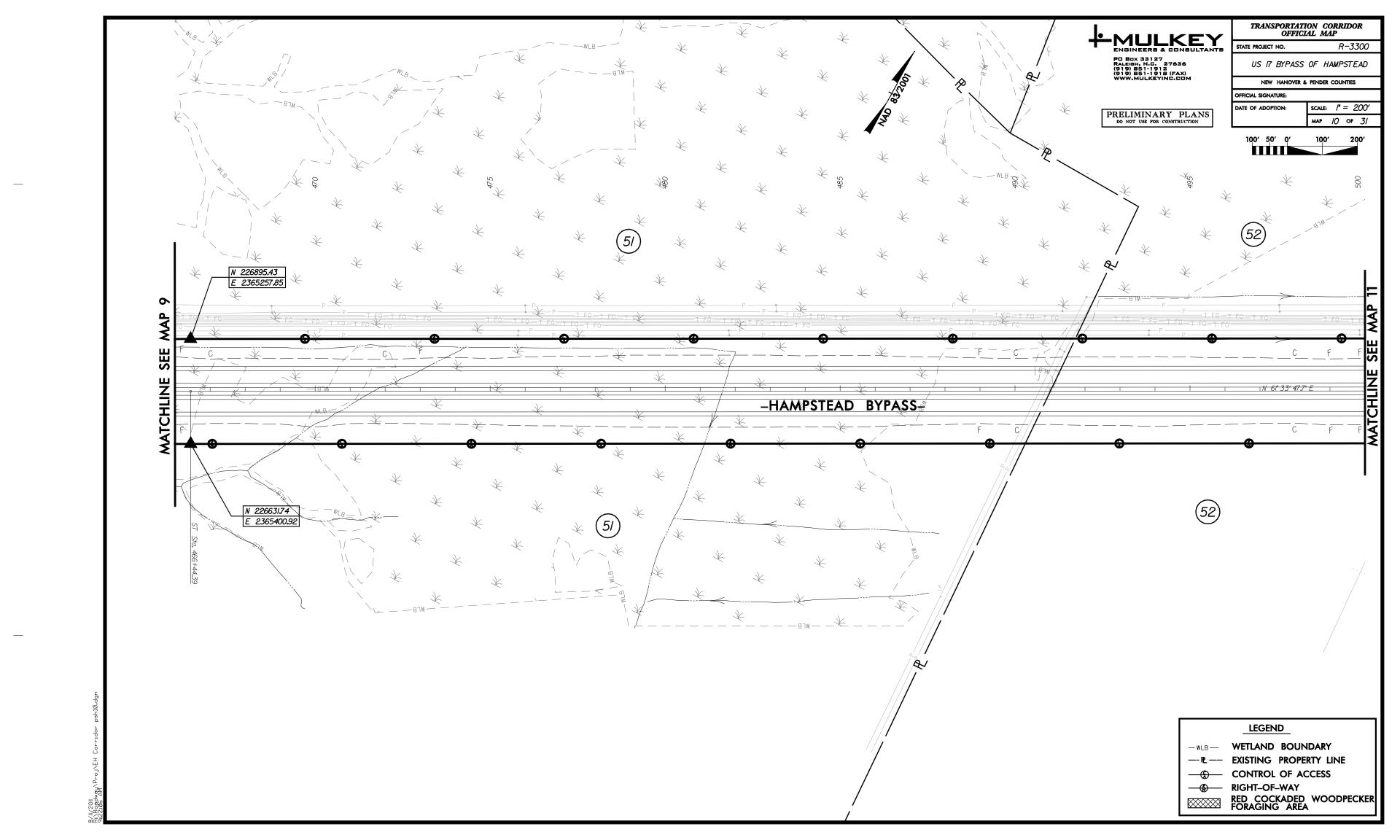


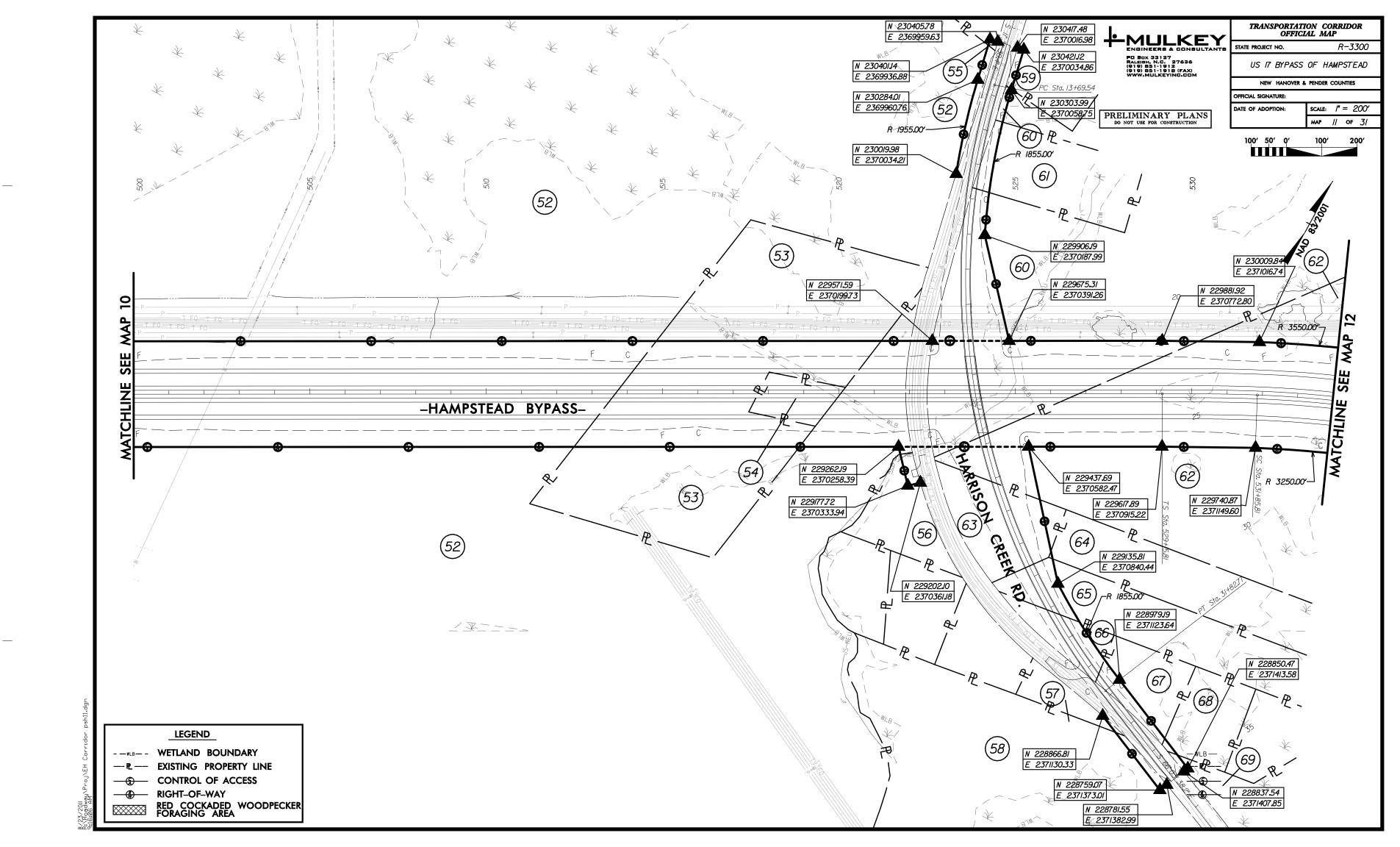


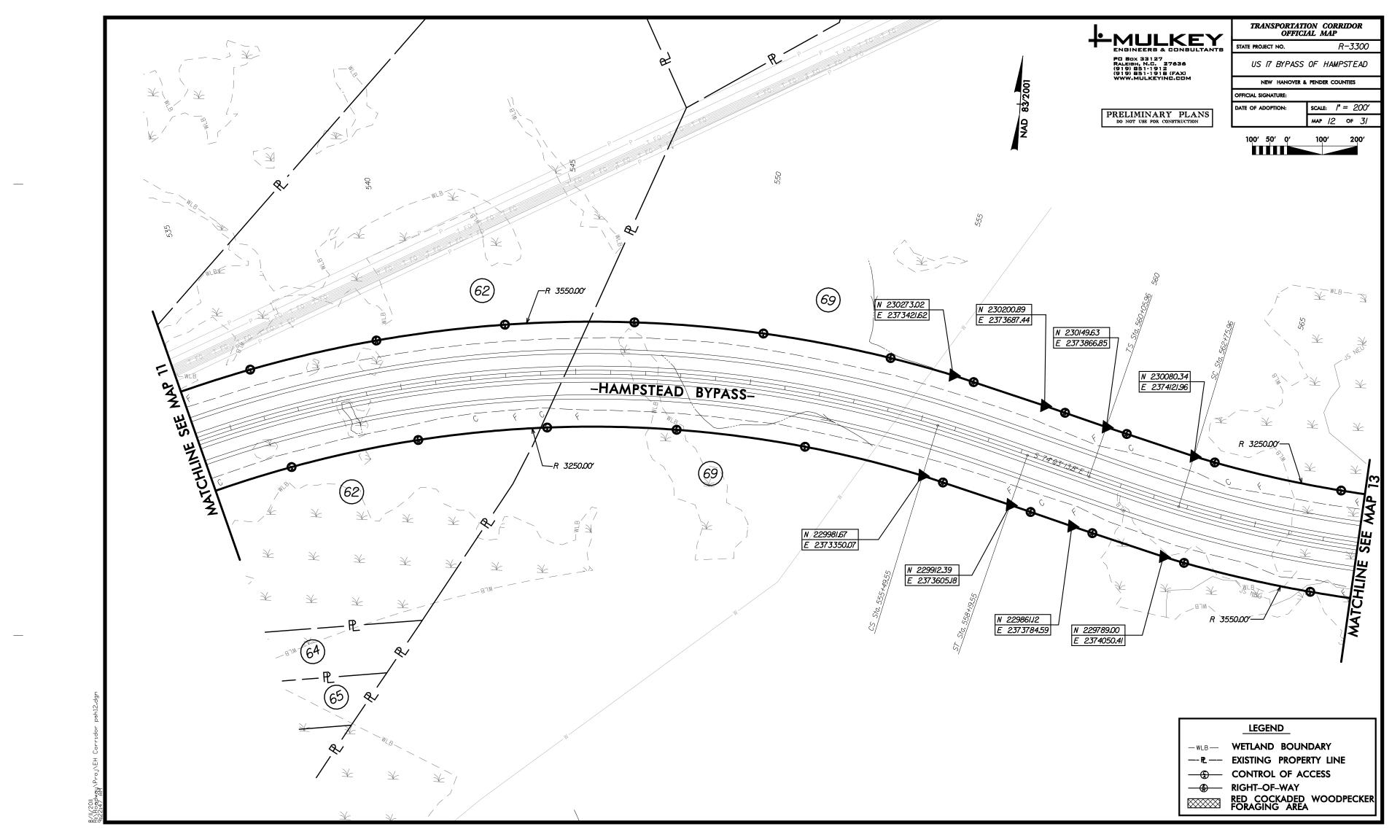


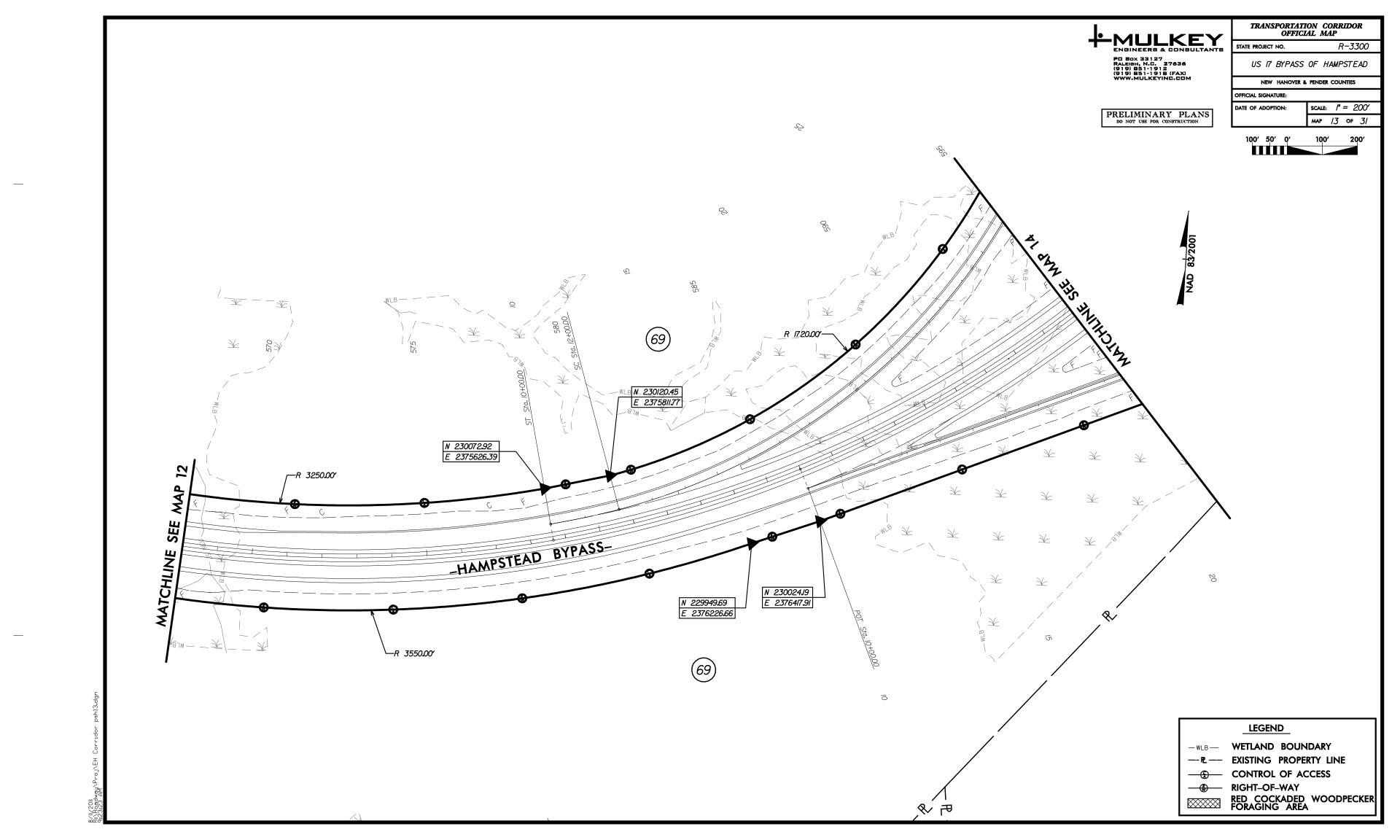


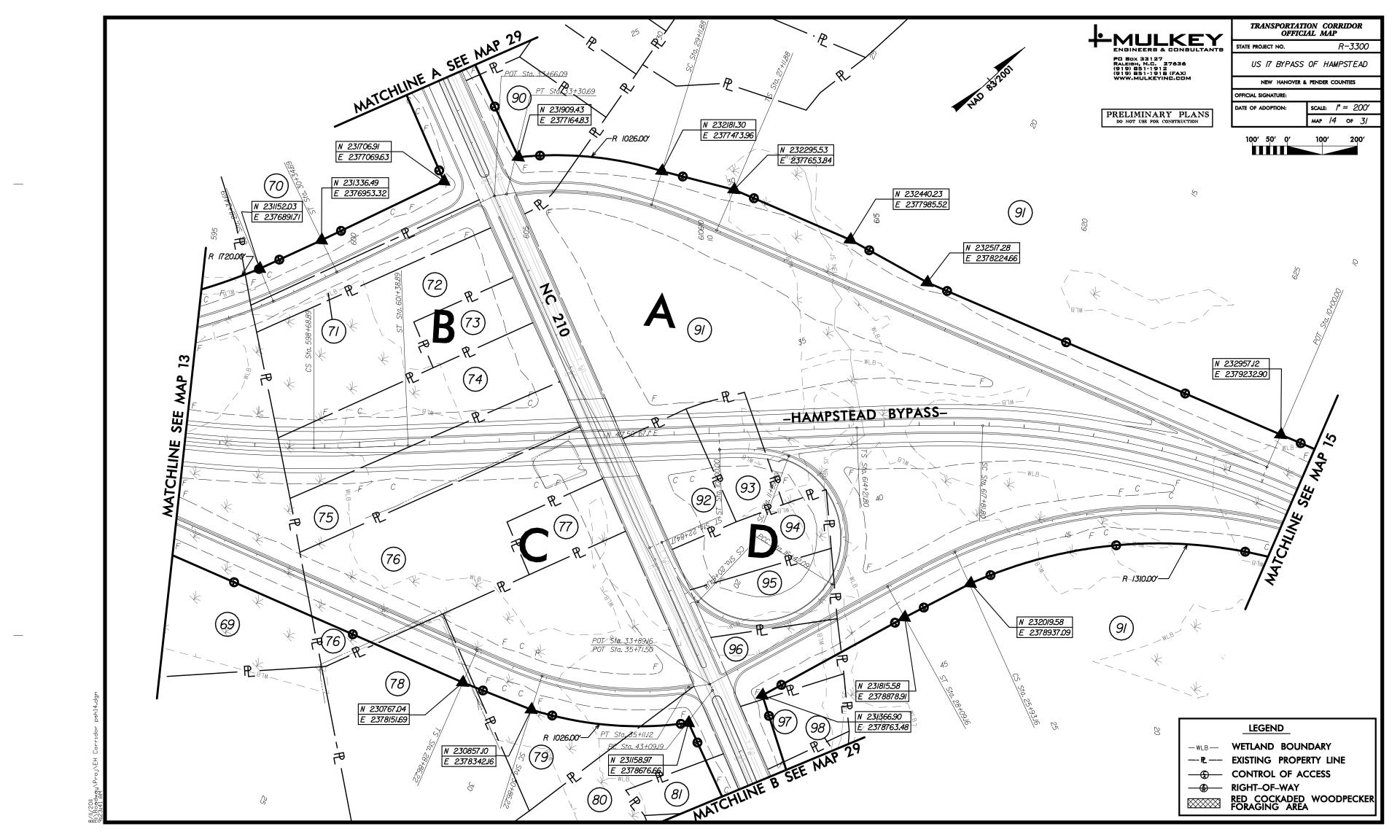


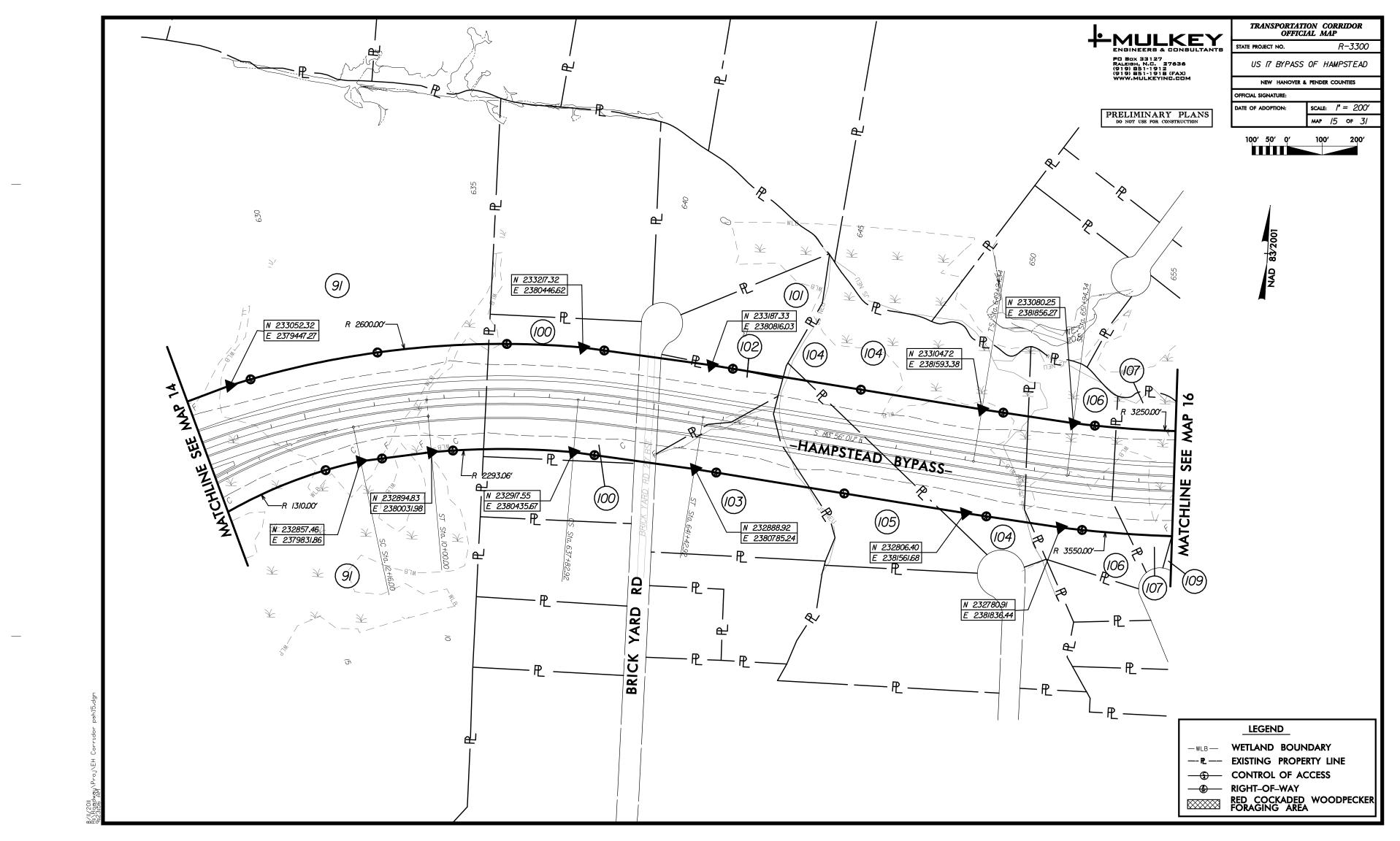


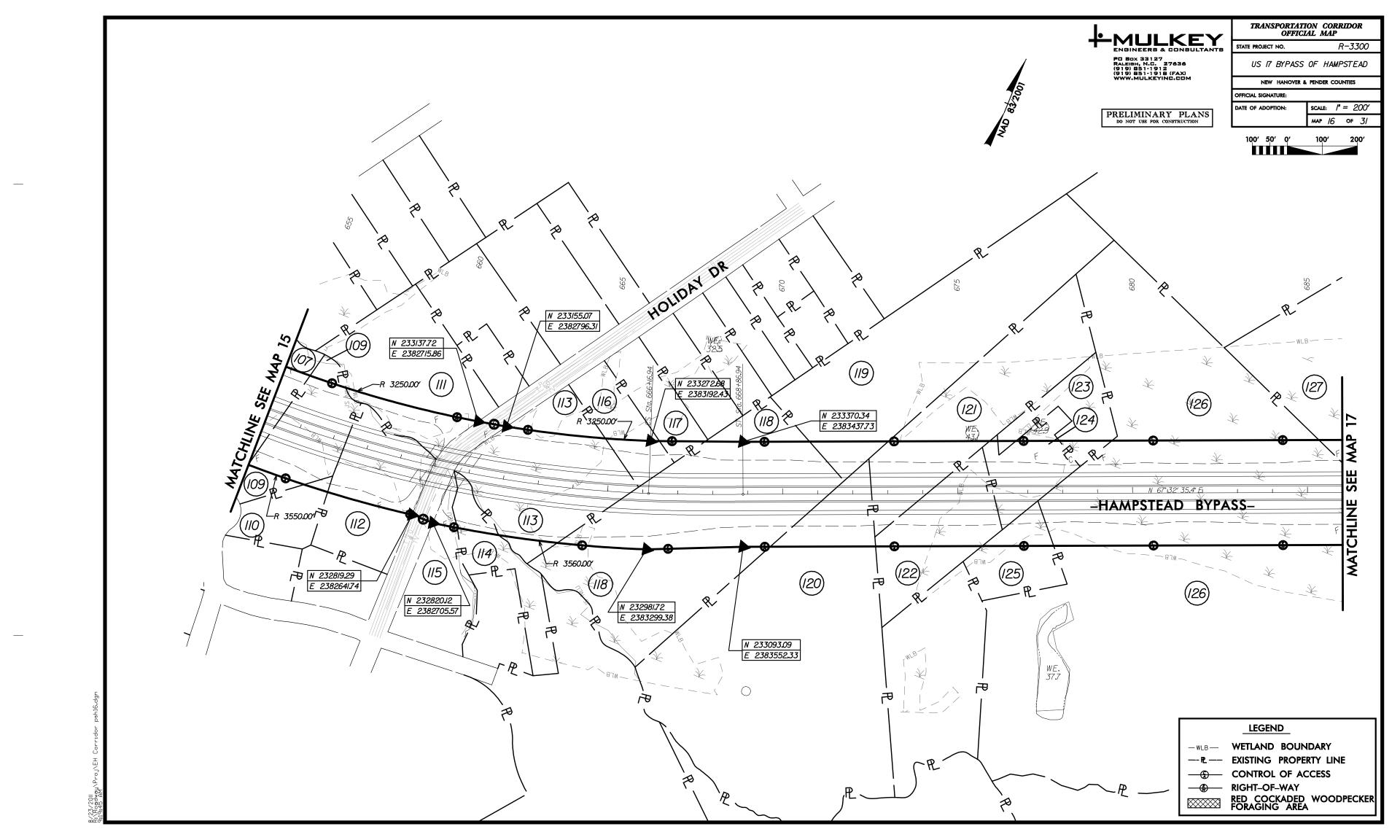


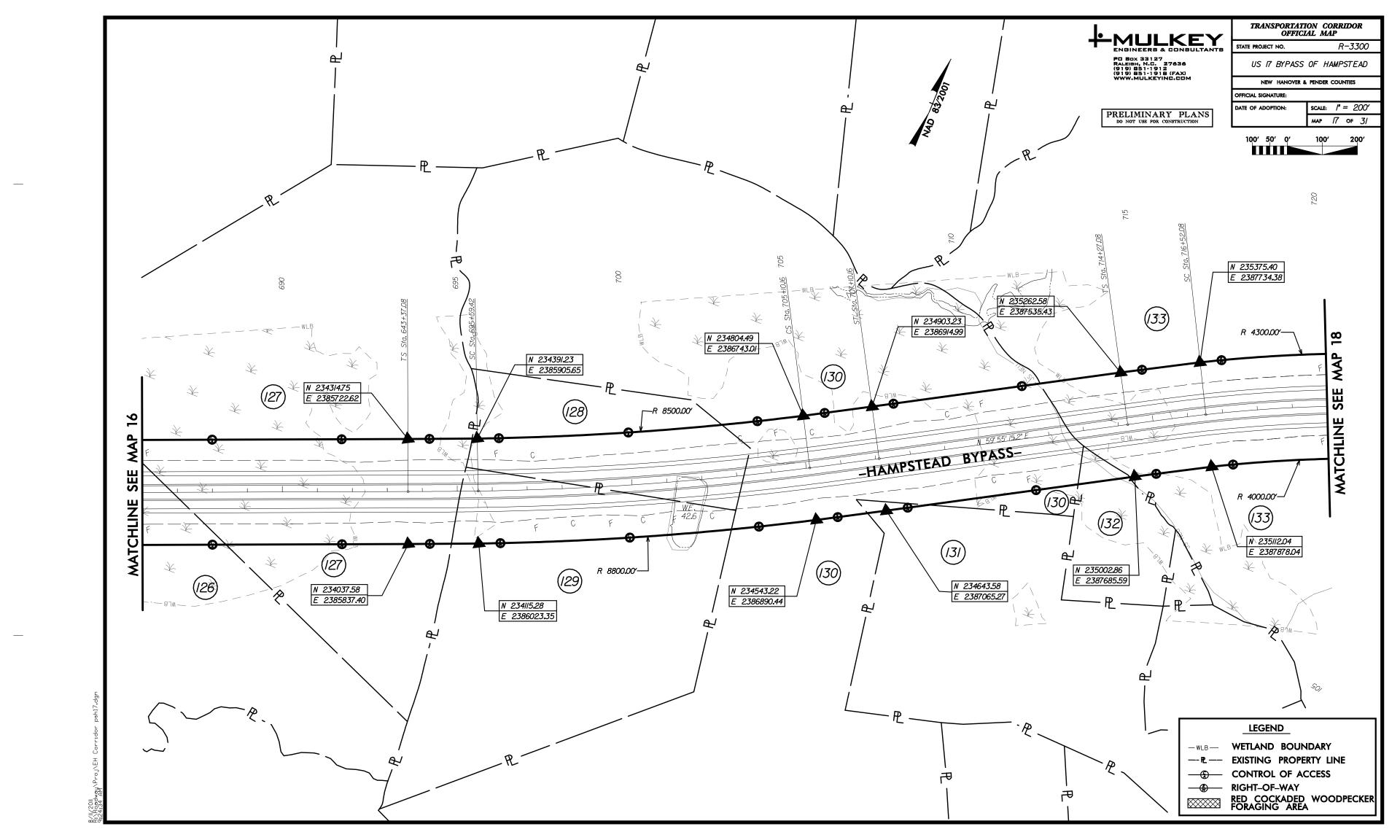


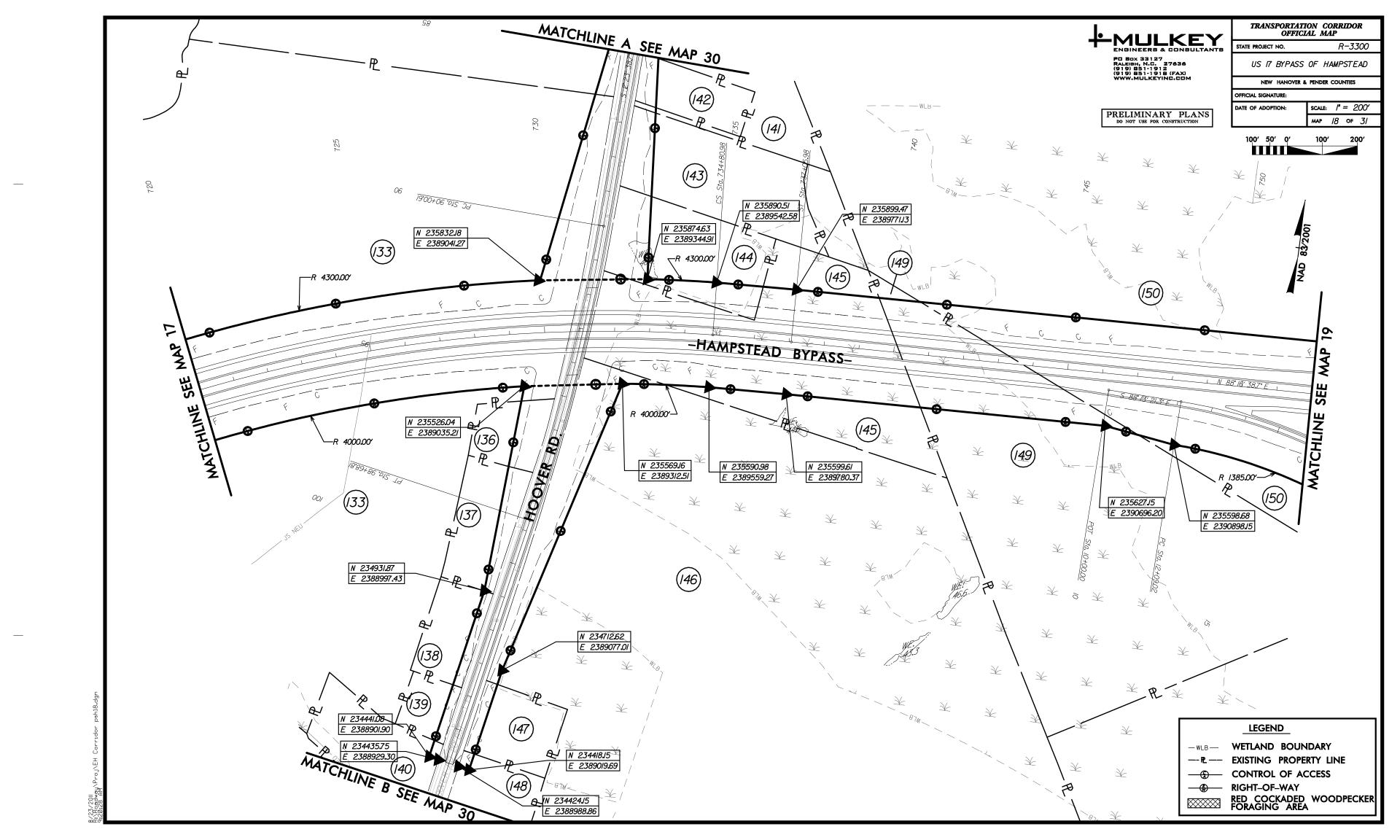


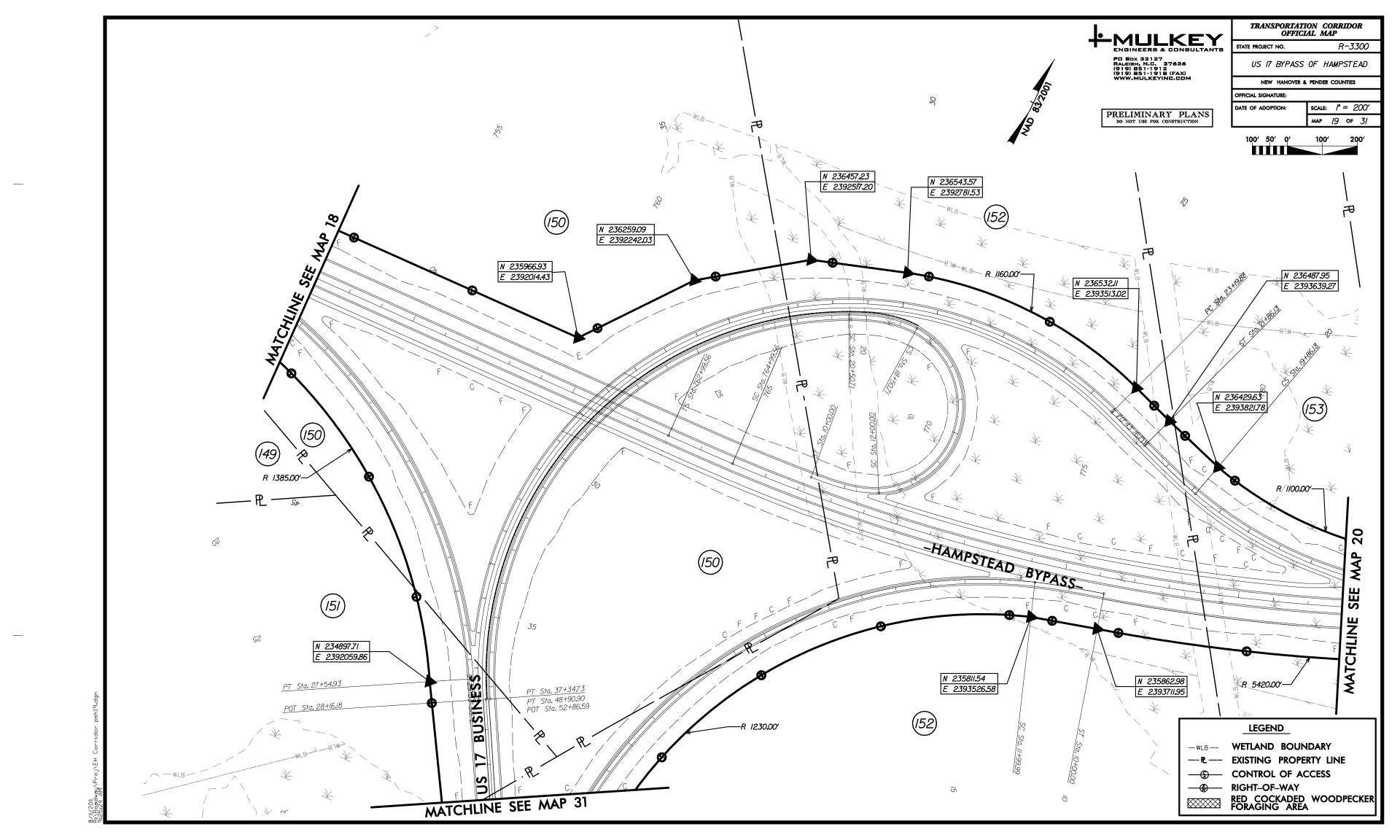


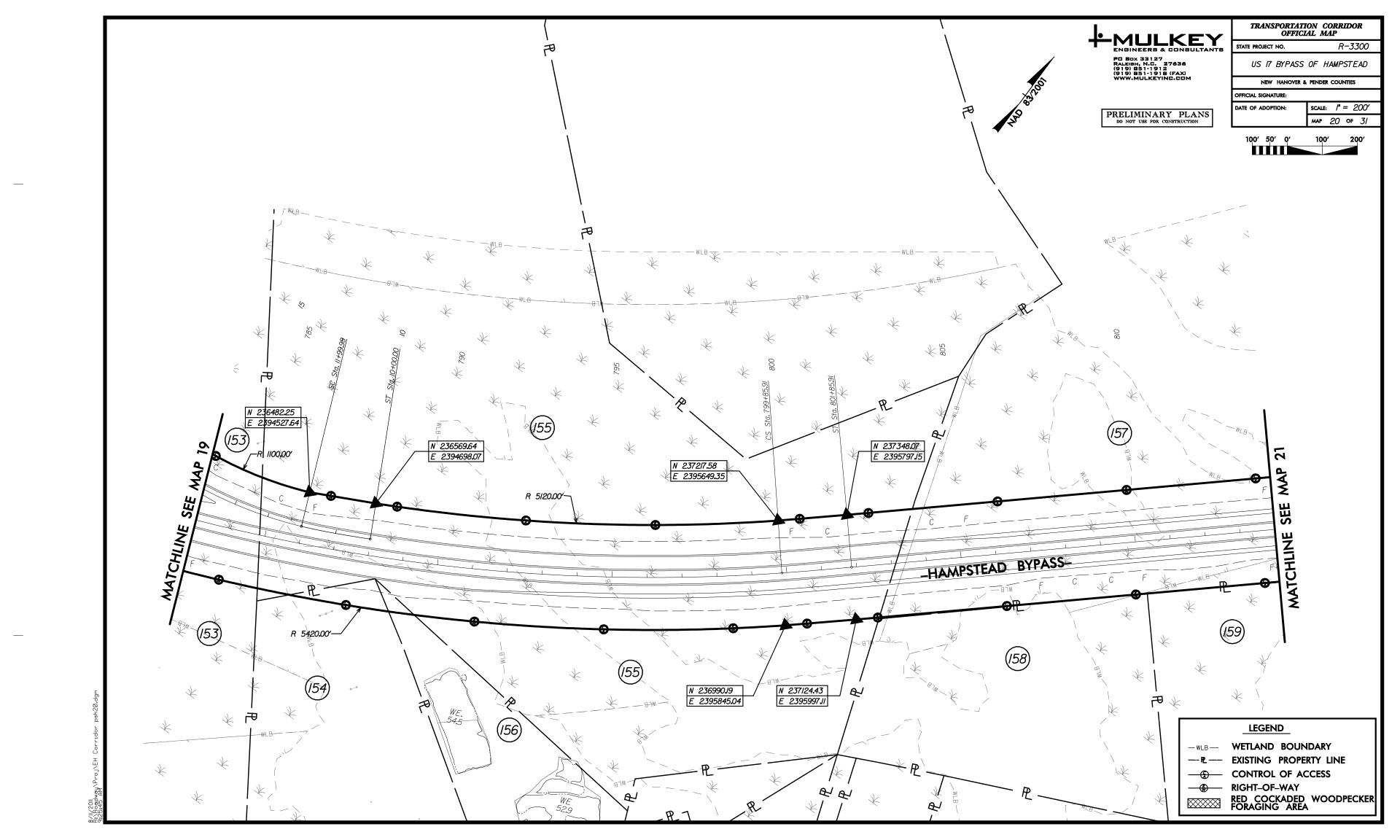


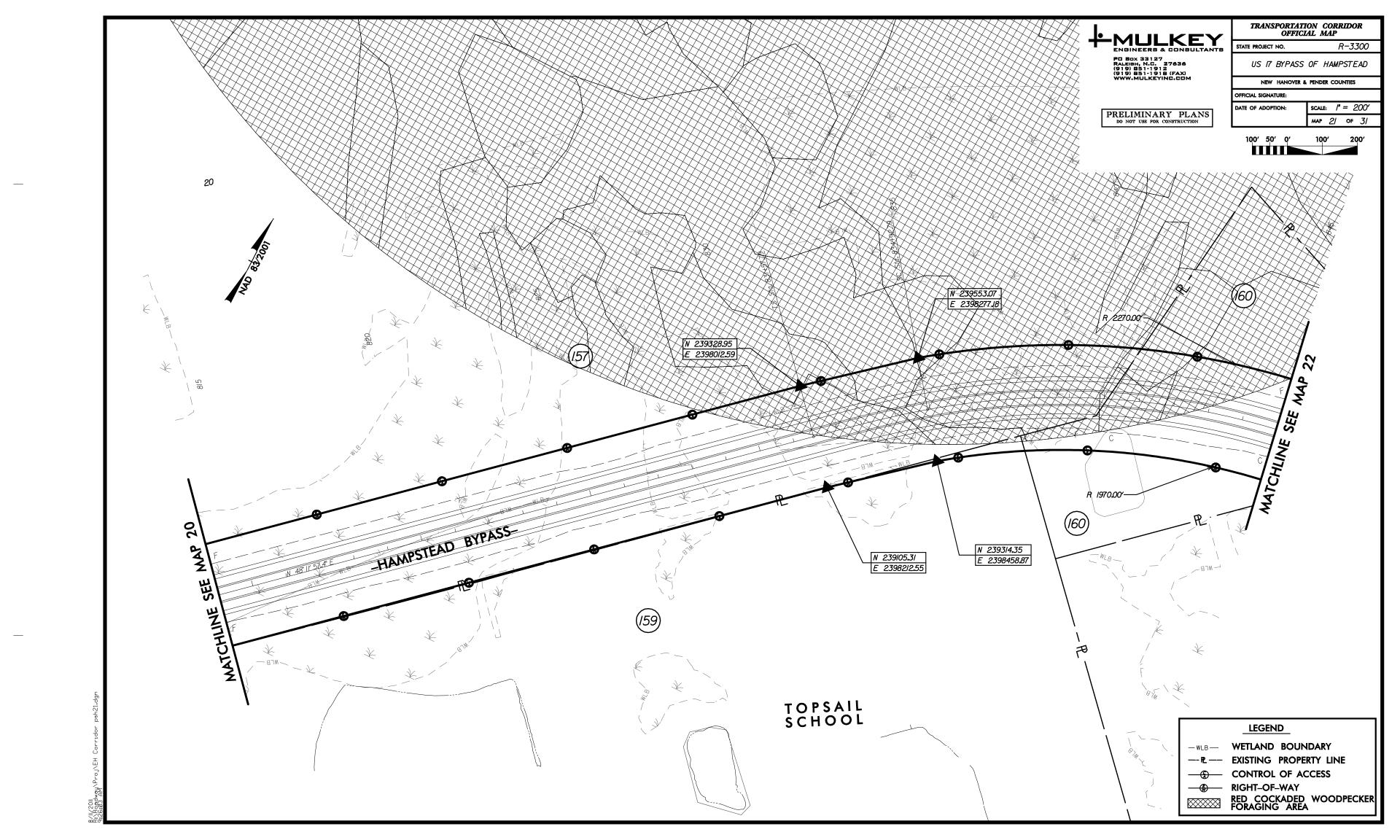


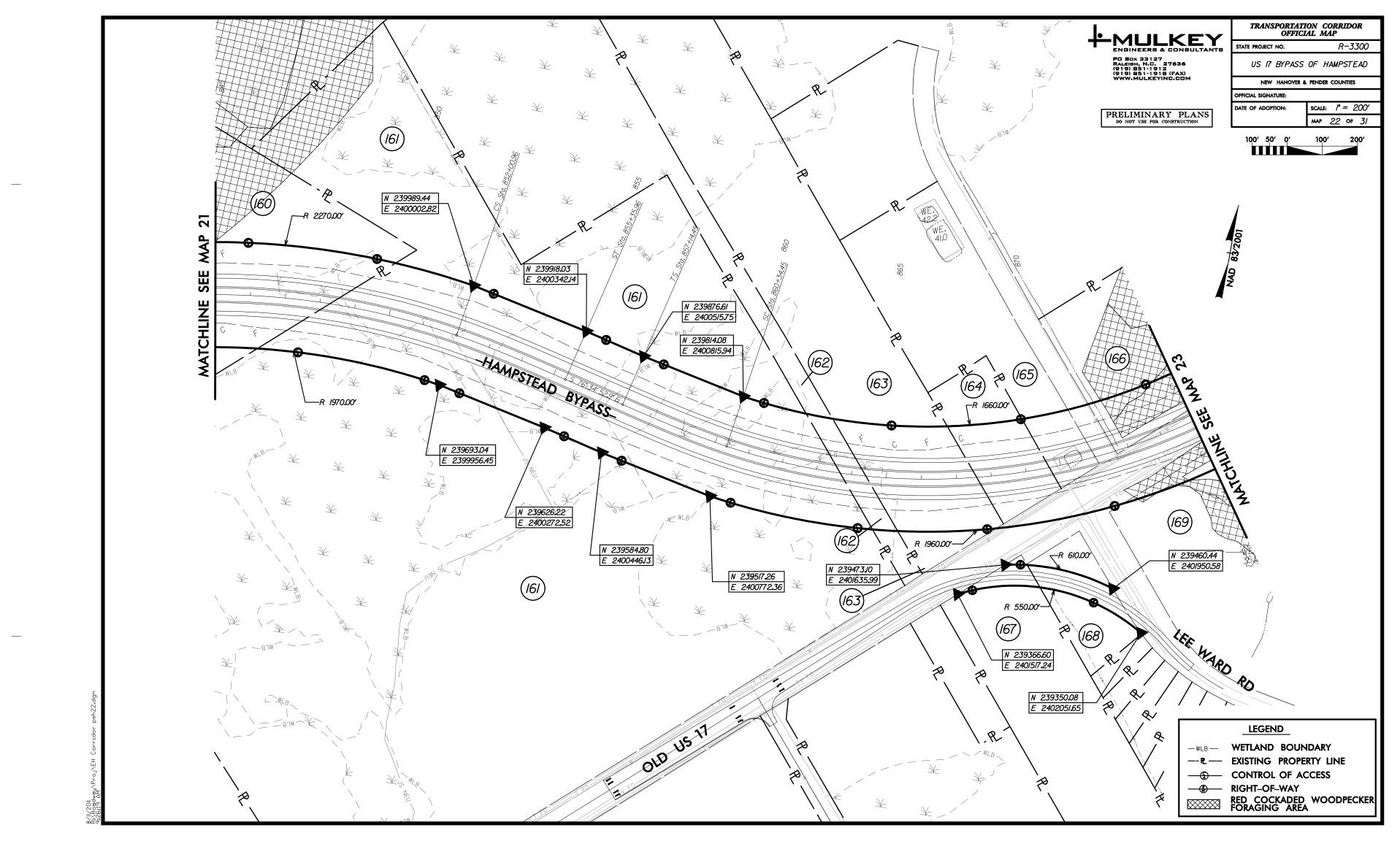


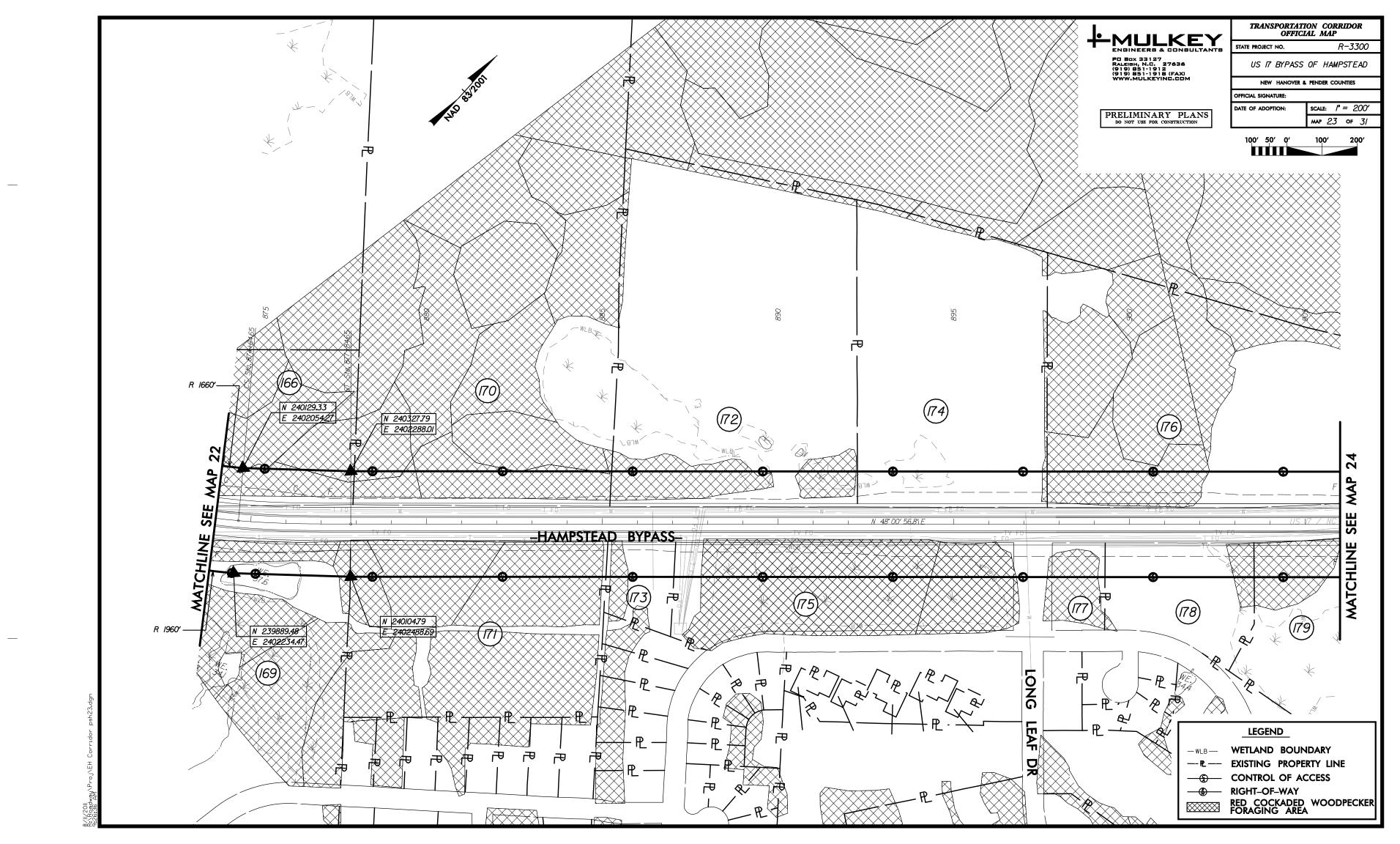


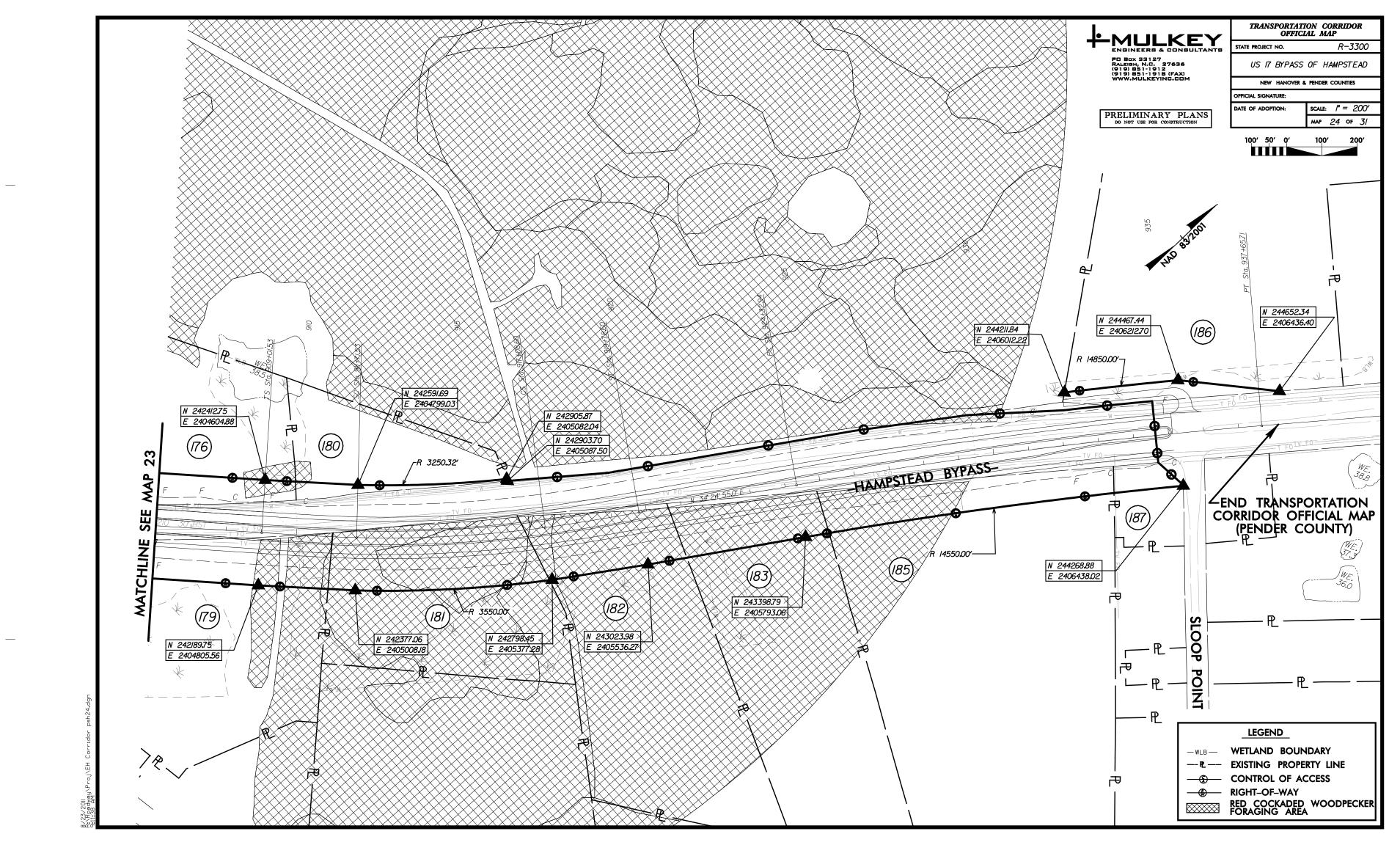


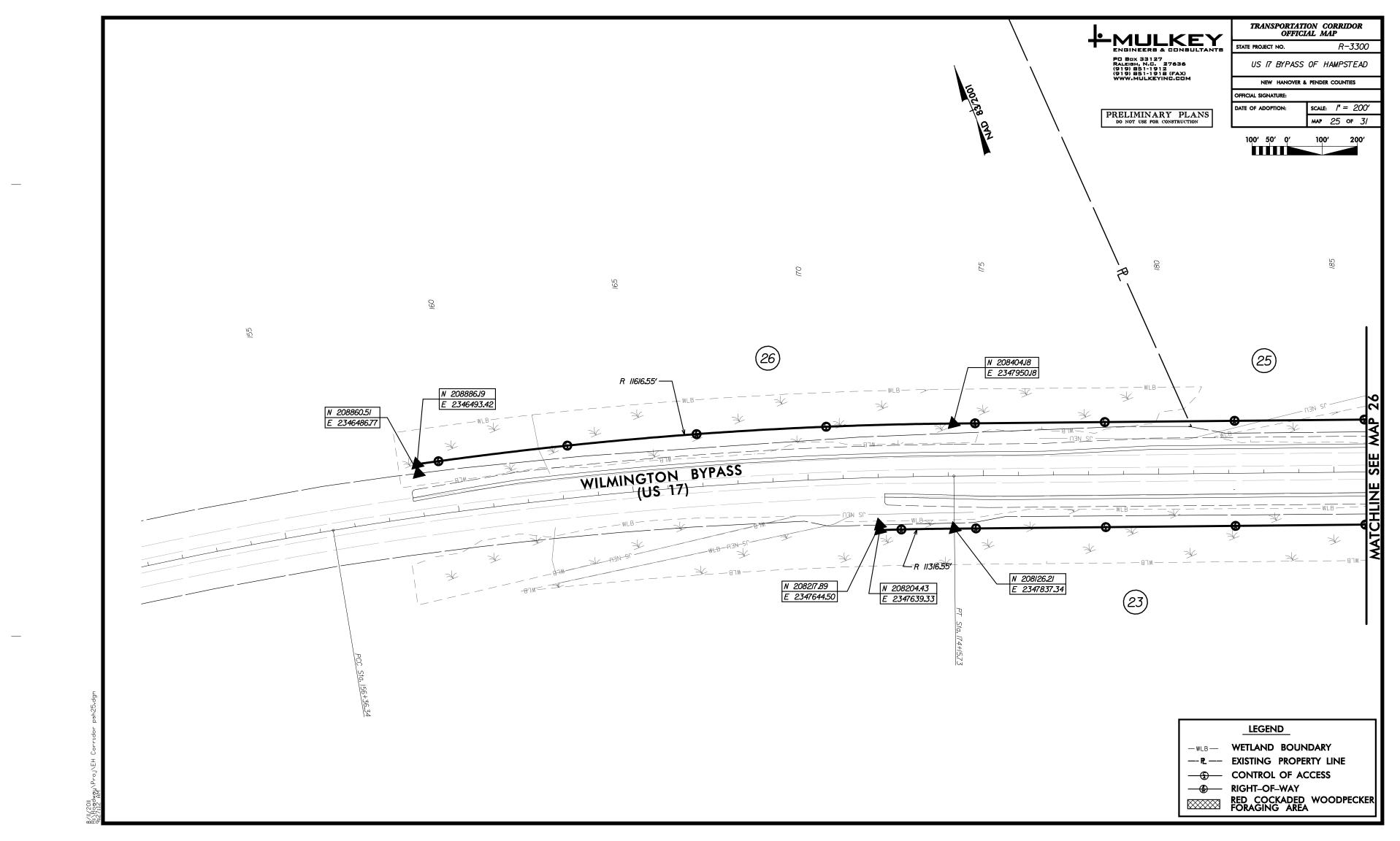


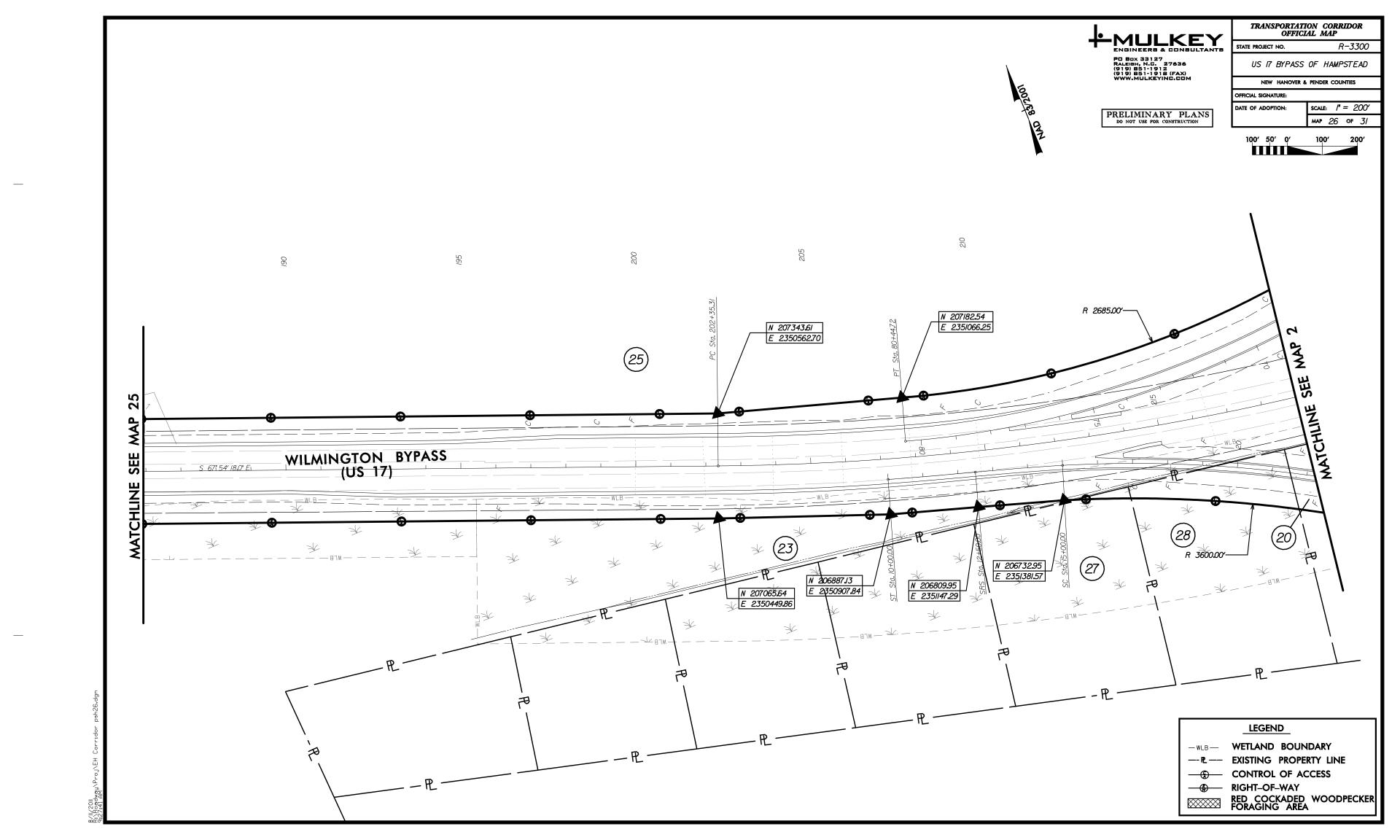


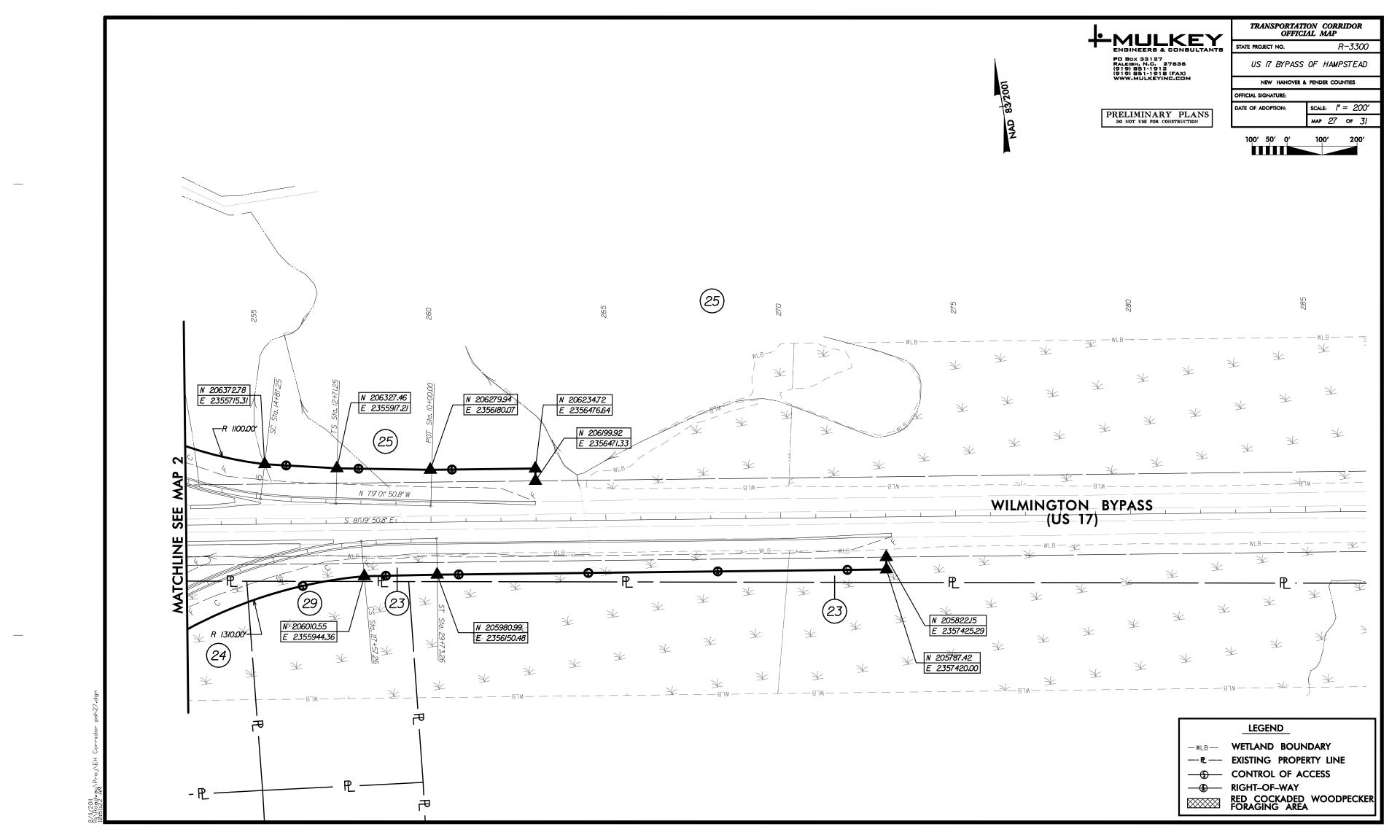


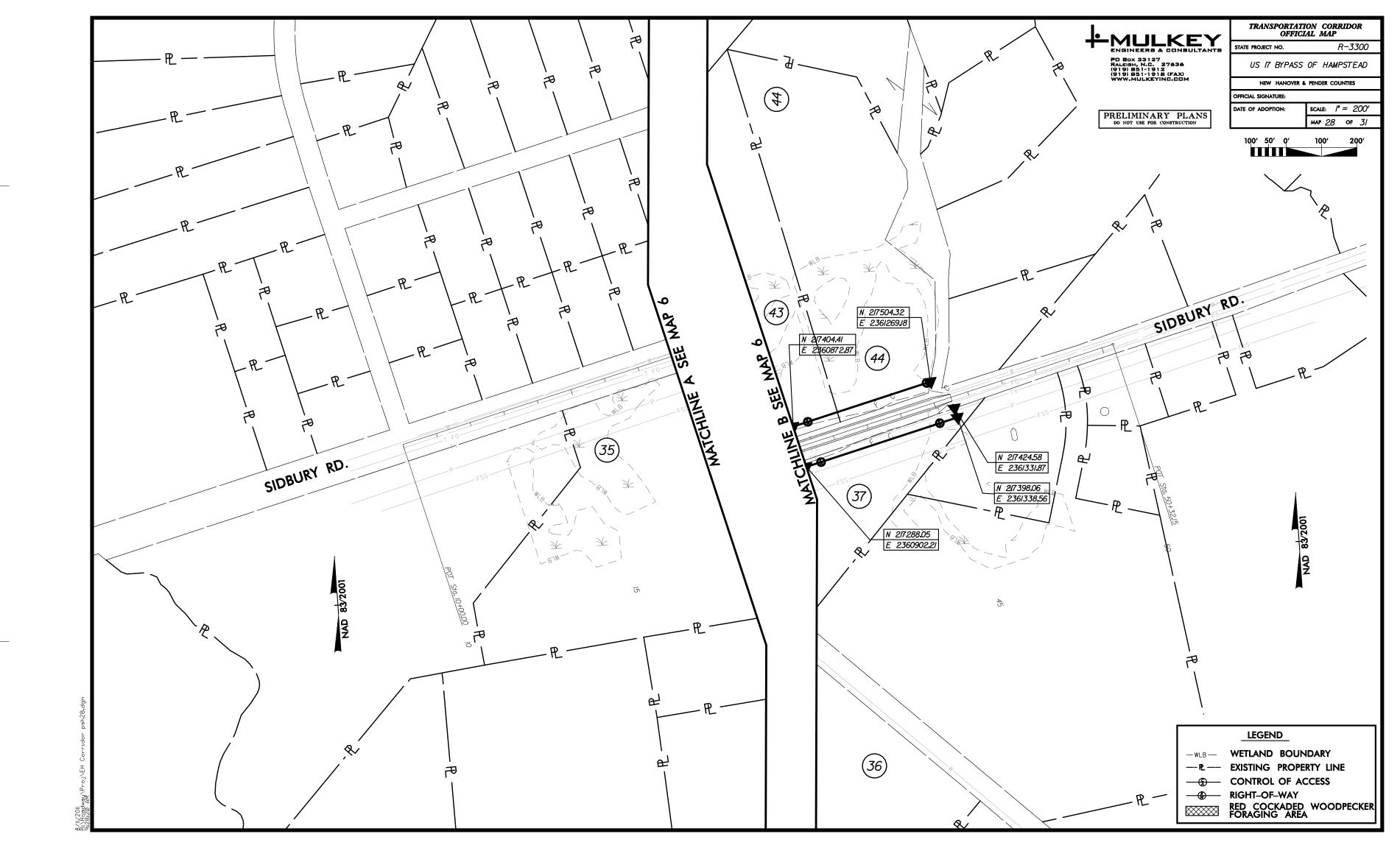


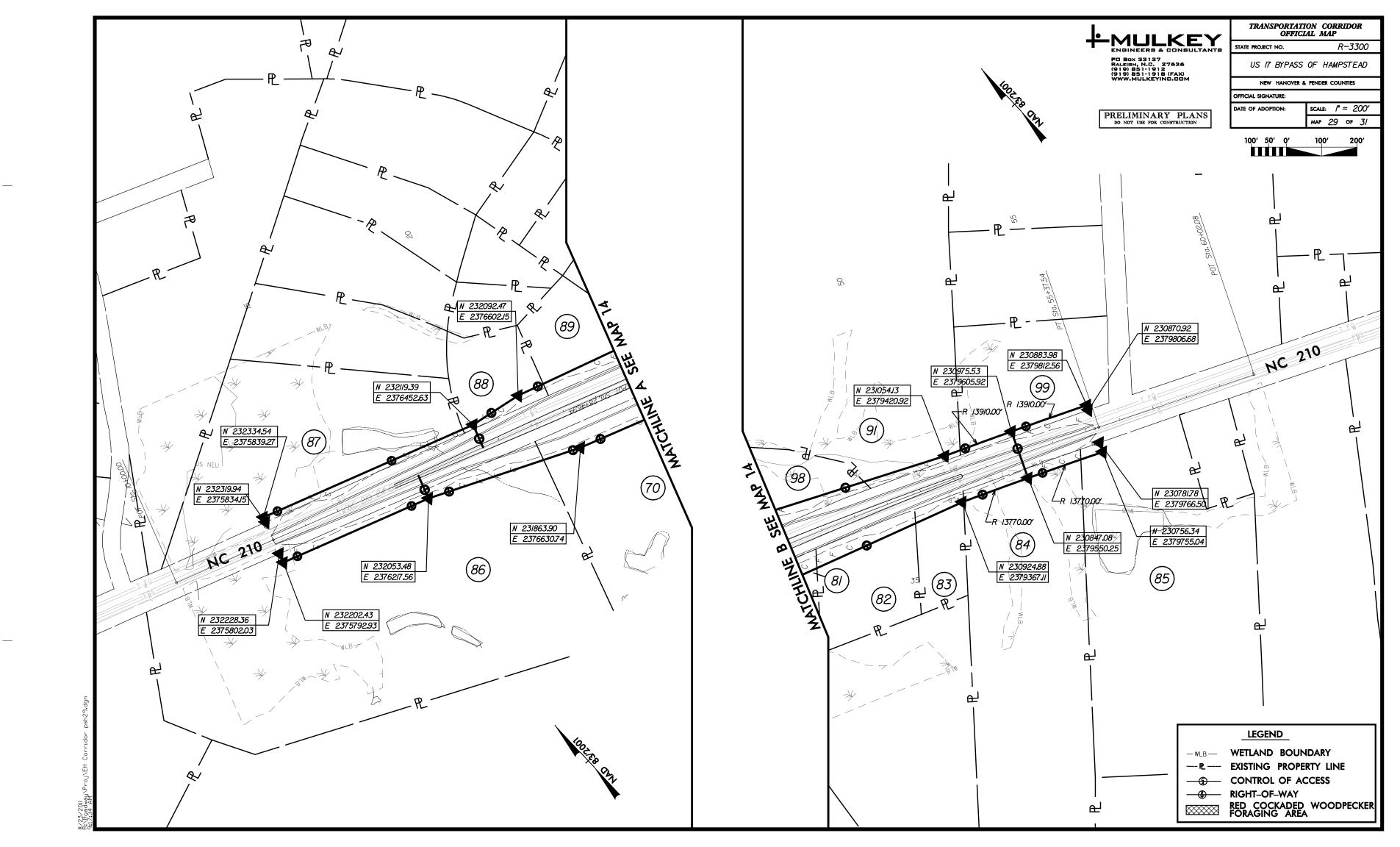


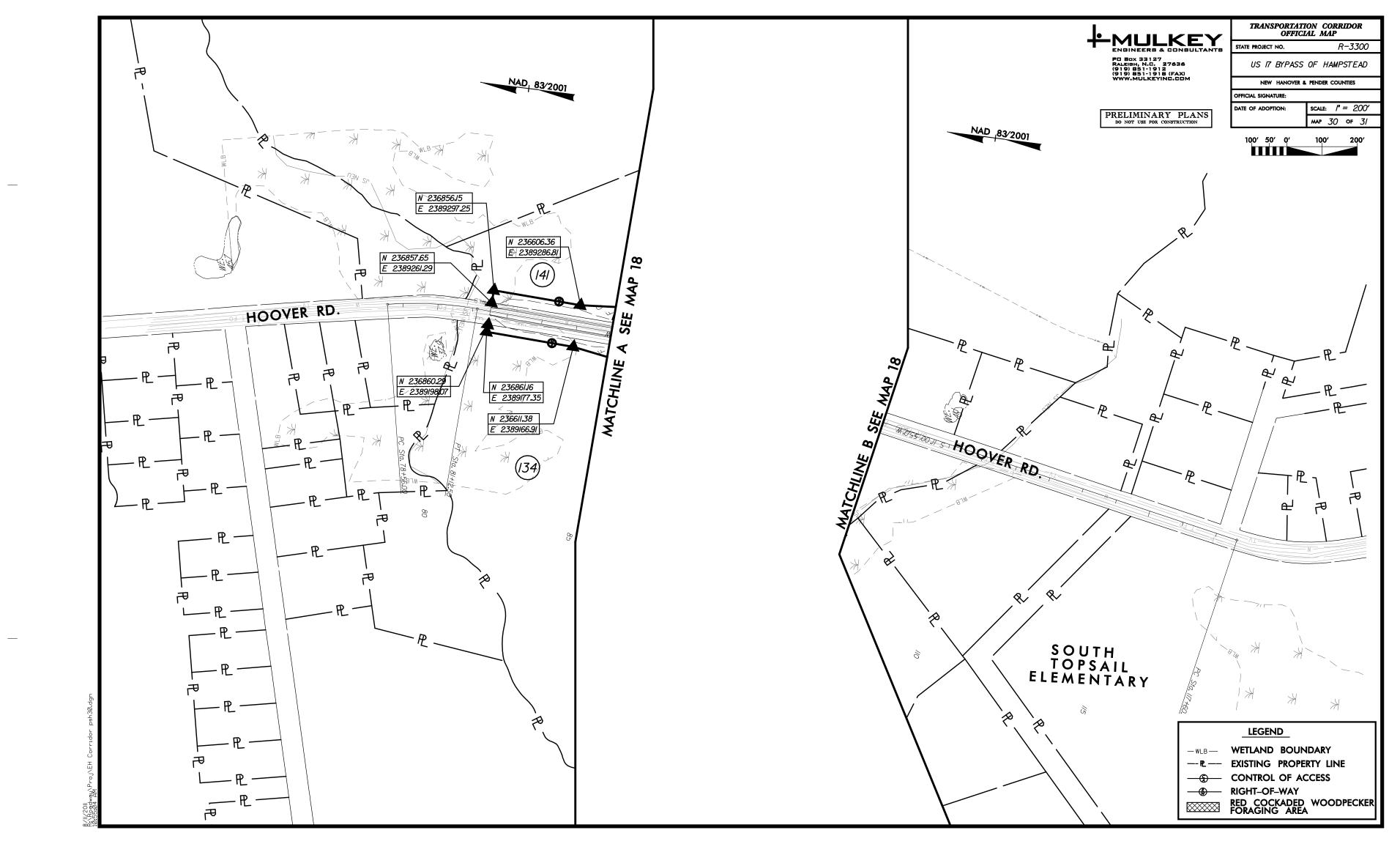


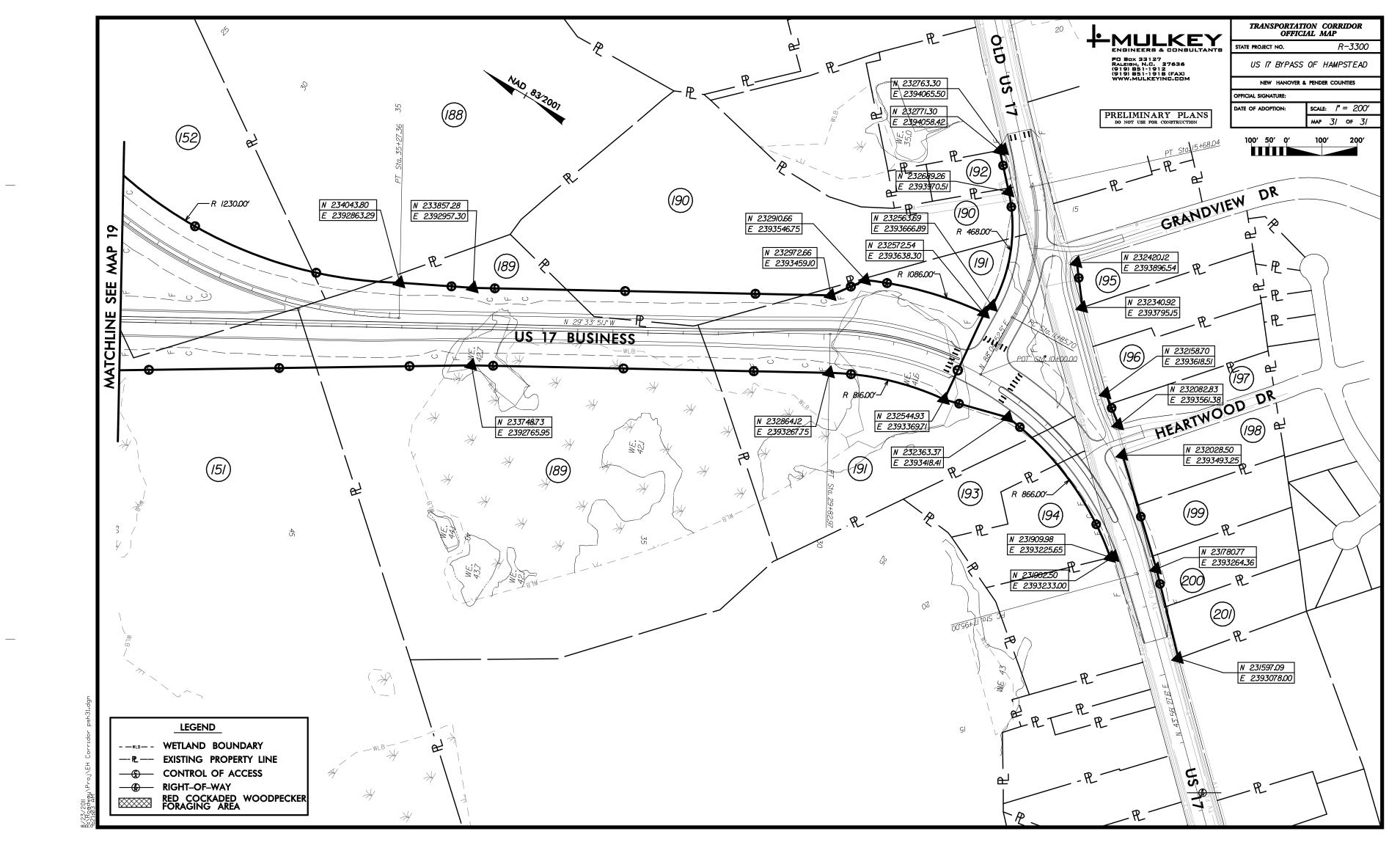














AGENDA ITEM 5A:

RESOLUTION SUPPORTING THE FILING OF THE HAMPSTEAD BYPASS TRANSPORTATION CORRIDOR OFFICIAL MAPS

ATTACHMENTS:

• RESOLUTION SUPPORTING THE FILING OF THE HAMPSTEAD BYPASS CORRIDOR PRESERVATION MAPS

WILMINGTON URBAN AREA METROPOLITAN PLANNING ORGANIZATION TRANSPORTATION ADVISORY COMMITTEE

RESOLUTION ADOPTING THE TRANSPORTATION CORRIDOR OFFICIAL MAPS FOR THE FUTURE HAMPSTEAD BYPASS (R-3300) AND DIRECTING STAFF TO FILE THESE MAPS WITH THE NEW HANOVER COUNTY AND PENDER COUTNY REGISTER OF DEEDS

WHEREAS, the Wilmington Urban Area Metropolitan Planning Organization provides transportation planning services for the City of Wilmington, Town of Carolina Beach, Town of Kure Beach, Town of Wrightsville Beach, Town of Belville, Town of Leland, Town of Navassa, New Hanover County, Brunswick County, Pender County, Cape Fear Public Transportation Authority and the NC Board of Transportation; and

WHEREAS, the US 17 Corridor Study includes the Hampstead Bypass (R-3300) and Military Cutoff extension (U-4751); and

WHEREAS, the US 17 Corridor study has been underway for several years and is part of the NC Strategic Highway Corridor Initiative to preserve and maximize long-term interconnectivity of core transportation corridors in North Carolina; and

WHEREAS, the proposed Hampstead Bypass (R-3300) extends from the Wilmington Bypass in New Hanover County to US 17 in Pender County; and

WHEREAS, various alternatives have been studied and opportunities for public input into the process have been extensive; and

WHEREAS, the number of alternatives under consideration has been reduced from thirteen to six with all options extending beyond the Topsail High School; and

WHEREAS, Alternative E-H has less residential and business displacements; and

WHEREAS, the Transportation Advisory Committee recognizes that the corridor will be selected following the completion of the environmental study; and

WHEREAS, due to the possibility of encroaching development it is critical to protect and preserve a transportation corridor; and

WHEREAS, North Carolina General Statutes 136.44-50 provides authority for local governments, North Carolina Department of Transportation, North Carolina Turnpike Authority, regional transportation agencies and the Wilmington MPO to preserve and protect transportation corridors; and

WHEREAS, the Transportation Advisory Committee held public hearings on November 15, 2011 and November 16, 2011 for the proposed corridor alignment.

NOW THEREFORE, be it resolved that the Wilmington Metropolitan Planning Organization's Transportation Advisory Committee hereby adopts the Transportation Corridor Official Maps for Alternative E-H of the Hampstead Bypass (R-3300) and directs staff to file these maps with the New Hanover County and Pender County Register of Deeds.

ADOPTED at a regular meeting of the Board of Commissioners on November 16, 2011.

Jonathan Barfield Jr., Chairman Transportation Advisory Committee
Mike Kozlosky, Secretary



AGENDA ITEM 5B:

RESOLUTION ADOPTING VARIANCE PROCEDURES FOR THE HAMPSTEAD BYPASS TRANSPORTATION CORRIDOR OFFICIAL MAPS

ATTACHMENTS:

- Hampstead Bypass Transportation Corridor Official Map Variance Procedures
- RESOLUTION ADOPTING THE HAMPSTEAD BYPASS TRANSPORTATION CORRIDOR OFFICIAL MAP VARIANCE PROCEDURES

Wilmington MPO Transportation Corridor Official Map Act Variance Procedures

NC General Statutes §136-44.50 Transportation Corridor Official Map Act Petitions for Variances Procedures

The purpose of this memorandum is to document the procedures used by Wilmington Metropolitan Planning Organization and local jurisdictions to respond to petitions we receive from owners or their representative for a variance of their property affected by a Transportation Corridor Official Map. This would occur when a property owner wishes to subdivide property or receive a building permit on property that is fully or partially impacted by an Official Map.

Petitions are sent to the Wilmington Metropolitan Planning Organization. They can come in through the local government or directly from an affected property owner. Reviews of the proposed construction or subdivision of the affected property and the Transportation Corridor Official Map are made to identify any possible impacts on the protected corridor.

If the variance request appears to not have an adverse impact on the ability to advance the project, a letter is prepared from the Executive Director of the Wilmington Metropolitan Planning Organization to the local government indicating the support for the local government granting the variance to the property owner. The owner is then able to proceed with the building permit application. All applicable local permits must be complied with. Any amendments to the original request or changes in property ownership will annul the variance, and an additional request must be submitted and approved before any construction or subdivision can proceed on the parcel.

If there is a negative impact on the future project, a letter is prepared from the Executive Director of the Wilmington Metropolitan Planning Organization to the local government recommending denial of the variance and starting the three year reservation period. At the end of the reservation period, the property owner may request the Department to acquire their property. If the Department does not acquire the affected parcel, then the property can be developed by the property owner.

Copies of all variance determination letters are sent to the NCDOT Division Engineer; NCDOT District Engineer; NCDOT Right of Way Branch and NCDOT Program Development – STIP Branch

WILMINGTON URBAN AREA METROPOLITAN PLANNING ORGANIZATION TRANSPORTATION ADVISORY COMMITTEE

RESOLUTION ADOPTING VARIANCE PROCEDURES FROM THE TRANSPORTATION CORRIDOR OFFICIAL MAP

WHEREAS, the Wilmington Urban Area Metropolitan Planning Organization provides transportation planning services for the City of Wilmington, Town of Carolina Beach, Town of Kure Beach, Town of Wrightsville Beach, Town of Belville, Town of Leland, Town of Navassa, New Hanover County, Brunswick County, Pender County, Cape Fear Public Transportation Authority and the NC Board of Transportation; and

WHEREAS, North Carolina General Statutes 136.44-50 provides authority for local governments, North Carolina Department of Transportation, North Carolina Turnpike Authority, regional transportation agencies and the Wilmington MPO to preserve and protect transportation corridors; and

WHEREAS, the Transportation Advisory Committee adopted the Transportation Corridor Official Maps for Alternative E-H of the Hampstead Bypass (R-3300) and directed staff to file these maps with the New Hanover County and Pender county Register of Deeds; and

WHEREAS, variance procedures are required to be established for owners and their representatives to request a variance from the Transportation Corridor Official Map; and

WHEREAS, these procedures would be used by Wilmington Metropolitan Planning Organization and local jurisdictions to respond to petitions we receive from owners or their representative for a variance of their property affected by a Transportation Corridor Official Map; and

WHEREAS, this would occur when a property owner wishes to subdivide property or receive a building permit on property that is fully or partially impacted by a Transportation Corridor Official Map.

NOW THEREFORE, be it resolved that the Wilmington Metropolitan Planning Organization's Transportation Advisory Committee hereby adopts the variance procedures to be used by Wilmington Metropolitan Planning Organization and local jurisdictions to respond to petitions we receive from owners or their representative for a variance of their property affected by a Transportation Corridor Official Map.

ADOPTED at a regular meeting of the Board of Commissioners on November 16, 2011.

Jonathan Barfield Jr., Chairman
Transportation Advisory Committee
Mike Kozlosky, Secretary



AGENDA ITEM 5C:

RESOLUTION SUPPORTING THE "FREEDOM ROADS" TRAILS PROGRAM

ATTACHMENTS:

- PROPOSED "FREEDOM ROADS" TRAIL BACKGROUND INFORMATION
- RESOLUTION SUPPORTING THE "FREEDOM ROADS" TRAIL PROGRAM

As of October 19, 2011 (1 of 3)

Proposed "Freedom Roads" Trail

To commemorate routes used by freedom seeking African Americans from the antebellum period to the end of the Civil War

"Freedom Roads" will recognize roads, rivers, and ports along North Carolina's Scenic Byways* that were critical to the efforts of enslaved African Americans seeking access to freedom, and those who supported these freedom seekers. "Freedom Roads" will specifically highlight freedom seeking via the Underground Railroad as well as avenues of liberation created during the Civil War.

This initiative is especially salient at this time, with the Sesquicentennial of the Civil War and approaching 150th anniversaries of both the Emancipation Proclamation and the 13th Amendment, which abolished slavery in the U.S. The maritime and land routes of "Freedom Roads" will lead to and/or link documented sites** with evidence of high and/or exceptional runaway activity, including colonial towns, ports, rivers, plantations, Quaker communities, Union occupied territories, contraband camps, and freedmen's colonies and settlements.

Educationally, this program will complement new Civil War educational and Interpretive materials that support the Department of Public Instruction curriculum guidelines. These materials were developed by the Department of Cultural Resources Division of State Historic Sites and history education experts.

"Freedom Roads" will consist of on-line resources for travelers, signage for designated and appropriate sites, temporary and permanent exhibits, and training and professional development opportunities for affiliate sites. The project will undertake complete design of temporary and permanent exhibits and display kiosks for utilization at Welcome Centers and up to five selected "Freedom Roads" locations. "Freedom Roads" will utilize social media and web-based platforms for marketing the project.

Connecting twelve (12) different Scenic Byways* across the state, this effort will ultimately become a free-standing trail system overseen by the African American Heritage Commission, which is a commission of the Department of Cultural Resources. (See enclosure for the guiding legislation for the African American Heritage Commission.) The project will utilize both in-house and contract expertise to complete the creation of the trail by 2015.

- * "Freedom Roads" include the following Scenic Byways that encompass documented transportation routes and sites used by sojourning freedom seekers and those who aided enslaved men, women, and children en route to freedom:
- 1. Roanoke Voyages Corridor
- 2. Football Road
- 3. North Durham Country Byway
- 4. Blue-Gray Scenic Byway
- 5. Brunswick Town Road
- 6. Cape Fear Historic Byway

- 7. Lafayette's Tour
- 8. Tar Heel Trace
- 9. Edenton-Windsor Loop
- 10. Perquimans Crossing
- 11. Pamlico Scenic Byway
- 12. Alligator River Route

Proposed "Freedom Roads" Trail

To commemorate routes used by freedom seeking African Americans from the antebellum period to the end of the Civil War

- ** "Documented sites include designations in the National Park Service's Network to Freedom (NTF) Underground Railroad program as well as sites and routes recognized by historians and/or archaeologists. Several of the latter are in the process of seeking designation in the Network to Freedom program. Designated and potential sites and routes
 - 1. + Colonial Park at Historic Edenton State Historic Site (Harriet Jacobs Escape)— Edenton, North Carolina
 - 2. *^ Ft. Fisher State Historic Site—Kure Beach, North Carolina
 - 3. + Great Dismal Swamp
 - 4. *^# James City ("Trent River Settlement")—New Bern, North Carolina
 - 5. ^ Mendenhall Plantation—Jamestown, North Carolina
 - 6. +# Neuse River
 - 7. + New Garden (Guilford College)—Greensboro, North Carolina
 - 8. + Old Town of Halifax at Historic Halifax State Historic Site—Halifax, North Carolina
 - 9. *+ Orange Street Landing— Wilmington, North Carolina
 - 10. + Pasquotank River
 - 11. #^ "Freedom Hill" Princeville, North Carolina
 - 12. + Rich Square, North Carolina
 - 13. #*+ Roanoke Island Freedmen's Colony at Ft. Raleigh National Historic Site—Manteo,
 - 14. + Roanoke River
 - 15. + Snow Camp, North Carolina
 - 16. + Somerset Place State Historic Site—Creswell, North Carolina
 - 17. ^ Stagville State Historic Site—Durham, North Carolina
 - 18. #^ Tar-Pamlico River
- 19.*Goldsboro
- 20.*Plymouth 21.*+Elizabeth City
- 22.*The Lower Cape Fear River
- 23. #Brunswick Town/Ft. Anderson
- 24.*Kinston
- 25. ^Little Washington
- *=U.S. Colored Troops or U.S. Navy Presence
- #=Civil War-Era Freedmen's/Contraband Settlement
- +=NPS Network to Freedom Sites
- ^=Potential sites with documented freedom seeking history

Proposed "Freedom Roads" Trail

To commemorate routes used by freedom seeking African Americans from the antebellum period to the end of the Civil War

MPOs:

- Wilmington MPO (William Gould's Escape into Union Navy, Escapes using the Cape Fear, U.S. Colored Troops at 2nd Battle of Ft. Fisher, Escape Behind Union Lines, Ongoing Presence of U.S. Colored Troops)
- 2. Goldsboro MPO (U.S. Colored Troops Occupation)
- 3. High Point MPO (Abolitionist Quaker Supporters of Freedom Seekers)
- 4. Greensboro MPO (New Garden Abolitionist Quakers and Supporters of Freedom Seekers)
- 5. Burlington-Graham MPO (Abolitionist Activity)
- 6. Durham-Chapel Hill-Carrboro MPO (Walker family Seeks Freedom from Enslavement)

RPOs:

- 1. Albemarle RPO (the Harriet Jacobs story at Colonial Park at Historic Edenton, Freedom Seekers' maroon colonies in the Great Dismal Swamp, Roanoke Island Freedmen's Colony, Resistance to Slavery at Somerset Place, U.S. Colored Troops at the Battle of Plymouth, U.S. Colored Troops Recruitment and Enlistment (Ex: Elizabeth City) Substantial Freedom Seeking Activity)
- Down East RPO (James City/Trent River Freedmen's Camp, Abraham Galloway, U.S. Colored Troops Recruitment at New Bern, Substantial Freedom Seeking Activity)
- 3. Eastern Carolina RPO (U.S. Colored Troops Recruitment and Enlistment, U.S. Colored Troops Military Presence, U.S. Colored Troops Occupation in areas surrounding Goldsboro)
- 4. Upper Coastal Plain RPO (Encampment/Settlement for Freedom Seekers During Civil War, Freedom Seeking)
- 5. Peanut Belt RPO (Substantial Freedom Seeking Activity, Abolitionist Activity)
- 6. Kerr-Tar RPO (Freedom Seeking)
- 7. Cape Fear RPO (Escape Behind Union Lines, Ongoing Presence of U.S. Colored Troops, Contraband/Freedmen's Encampment)
- 8. Mid-East RPO (Union Military Action by African Americans)

WILMINGTON URBAN AREA METROPOLITAN PLANNING ORGANIZATION TRANSPORTATION ADVISORY COMMITTEE

RESOLUTION SUPPORTING THE "FREEDOM ROADS" TRAILS PROGRAM

WHEREAS, the Wilmington Urban Area Metropolitan Planning Organization provides transportation planning services for the City of Wilmington, Town of Carolina Beach, Town of Kure Beach, Town of Wrightsville Beach, Town of Belville, Town of Leland, Town of Navassa, New Hanover County, Brunswick County, Pender County, Cape Fear Public Transportation Authority and the North Carolina Board of Transportation; and

WHEREAS, the "Freedom Roads" trails program will recognize roads, rivers and ports along North Carolina Scenic Byways that were critical to efforts of enslaved African Americans seeking access to freedom and those who supported the freedom seekers; and

WHEREAS, "Freedom Roads" will significantly highlight freedom seeking via the underground Railroad as well as avenues of liberation created during the Civil War; and

WHEREAS, "Freedom Roads" is not requesting funding but rather the "Freedom Roads" will support economic growth in communities through heritage tourism opportunities along North Carolina's Scenic Byways; and

WHEREAS, there are several sites within the Wilmington MPO planning area boundary that include: William Gould's Escape into Union Navy, Escapes using the Cape Fear, U.S. Colored Troops at 2nd Battle of Ft. Fisher, Escape Behind Union Lines and Ongoing Presence of U.S. Colored Troops.

NOW THEREFORE, be it resolved by the Wilmington Urban Area Metropolitan Planning Organization's Transportation Advisory Committee hereby supports the "Freedom Roads" Trails Program in the state of North Carolina.

ADOPTED at a regular meeting of the Wilmington Urban Area Metropolitan Planning Organization Transportation Advisory Committee on November 16, 2011.

Jonathan Barfield Jr., Chairman	
Transportation Advisory Committee	
Mike Kozlosky, Secretary	



AGENDA ITEM 5E:

ADOPTION OF THE 2012 MEETING CALENDAR

ATTACHMENTS:

• 2012 WILMINGTON MPO MEETING CALENDAR



WILMINGTON URBAN AREA Metropolitan Planning Organization

P.O. Box 1810 Wilmington, North Carolina 28402 910 341 3258 910 341 7801 FAX

Members:

City of WILMINGTON Lead Planning Agency

Town of CAROLINA BEACH

Town of KURE BEACH

Town of WRIGHTSVILLE BEACH

NEW HANOVER County

Town of BELVILLE

Town of LELAND

Town of NAVASSA

BRUNSWICK County

PENDER County

CAPE FEAR
Public Transportation
Authority

North Carolina BOARD OF TRANSPORTATION TO: TAC Members

FROM: Mike Kozlosky, Executive Director

DATE: November 9, 2011

SUBJECT: Proposed 2012 WMPO Meeting Calendar

Technical Coordinating Committee	Transportation Advisory Committee
January 11	January 25
February 15	February 29
March 14	March 28
April 11	April 25
May 16	May 30
June 13	June 27
July – no meeting scheduled	July – no meeting scheduled
August 15	August 29
September 12	September 26
October 17	October 31
November 28	November – no meeting scheduled
December –No meeting	December 12



AGENDA ITEM 6A:

CITY OF WILMINGTON/WILMINGTON MPO UPDATES

ATTACHMENTS:

• CITY OF WILMINGTON/WILMINGTON MPO PROJECT UPDATE (OCTOBER)

CITY OF WILMINGTON/WILMINGTON MPO STATUS UPDATE OCTOBER 2011

WILMINGTON BYPASS (No Significant Changes)

Project Description/Scope: Construct the Wilmington Bypass from US 421 in New Hanover County to US 17 in Brunswick County.

Current Status: NCDOT has let the design and construction of the Wilmington Bypass Section "A" from US 17 to US 74/76 as a "design-build" project. They anticipate completing this section of the Bypass in 2013. The Wilmington Bypass "Section B" is funded from FY 2013 through 2020. All of the municipalities and counties within the Wilmington MPO adopted resolutions encouraging NCDOT to explore funding options to accelerate the "B" section of the Wilmington Bypass. On September 7th the Governor announced the acceleration of the Bypass and a new expected completion date of 2016.

CAPE FEAR COMMUTES 2035 TRANSPORTATION PLAN (No significant change)

Project Description/Scope: Cape Fear Commutes 2035 is a federally-mandated assessment of the current and future transportation needs of people and goods within the Wilmington MPO area.

Current Status: The MPO's Transportation Advisory Committee adopted *Cape Fear Commutes 2035 Transportation Plan* on December 15th. All municipalities and counties have formally adopted the plan. The Wilmington MPO has completed the 2011-2012 Wilmington MPO Strategic Business Plan. The plan was adopted by the TAC on June 29th. Staff will utilize this plan to track the implementation of the Cape *Fear Commutes 2035 Transportation Plan*. **Staff presented the first quarter status to the CAC on October 19th.**

<u>CAPE FEAR SKYWAY</u> (No significant change)

Project Description/Scope: Construct the Cape Fear Skyway that will link from in the vicinity of US 17 to Independence Boulevard and Carolina Beach Road.

Current Status: The NHC Board of Commissioners, Brunswick County Board of Commissioners and Wilmington City Council passed resolutions supporting the preservation of the potential northern route and directed staff to work with the MPO to file a map for the potential northern alignment. On November 18th, the Town of Leland voted to decline to approve a transportation official corridor map for the Cape Fear Skyway within the Town of Leland. The North Carolina Turnpike Authority (NCTA) held a public workshop on March 22nd in Brunswick County and March 24th in New Hanover County.

Next Steps: The NCTA continues to work through the environmental review process.

CITY OF WILMINGTON COLLECTOR STREET PLAN

Project Description/Scope: Complete a city-wide area collector street plan including Monkey Junction.

Current Status: The Steering Committee met on April 5th to discuss the plan and street cross-sections. Staff has received and reviewed a draft of the report. The Consultant continues to revise the draft based on comments provided by the City.

Next Steps: A public workshop was held on October 20th with 31 residents in attendance. Staff is reassessing the schedule. Staff anticipates additional work and an additional public workshop before presenting the Collector Street to the Wilmington City Council and TAC early next year.

COMPREHENSIVE GREENWAY PLAN

Project Description/Scope: Complete a Comprehensive Greenway Plan for the City of Wilmington and New Hanover County. The greenway plan would lay the foundation for a comprehensive greenway network throughout the community.

Current Status: The Wilmington MPO has amended the Unified Planning Work Program to include the Comprehensive Greenway Plan and the City of Wilmington and New Hanover County have each committed \$20,000 for the development of the plan. The funding has been appropriated and staff has prepared the Request for Proposals (RFP). The MPO received proposals from Alta/Greenways, Stewart and Susan Hatchell. A selection committee from the City, WMPO and County are currently reviewing the proposals. Proposal rating sheets are due November 8th and then the MPO will determine to select or interview firms.

Next Steps: Kick off the planning effort after the beginning of the calendar year.

MARKET STREET CORRIDOR STUDY

Project Description/Scope: Develop a corridor plan for Market Street from Colonial Drive to the Pender County line.

Current Status: The Market Street Corridor Study was adopted by the TAC on August 10th. The Wilmington MPO, City and County will now begin the process to vet the "draft" ordinances in an effort to implement the plan.

MULTI-MODAL TRANSPORTATION CENTER (No significant change)

Project Description/Scope: Purchase right-of-way, develop design plans and construct the Wilmington Multimodal Transportation Center between N. 3rd, N. 4th, Hanover and Red Cross streets.

NCDOT hired Moffit & Nichol Associates and Ko & Associates to complete the Environmental Assessment (EA) for the Wilmington Multi-modal Transportation Center. NCDOT is continuing the development of the EA. The work group has decided to separate the environmental documents for the rail and public transportation elements. The EA for the public transportation element is expected to be completed by the end of the calendar year. NCDOT is pursuing securing an option on the U-Haul property until completion of the EA.

N. 3RD STREET CORRIDOR STREETSCAPE IMPROVEMENTS

Project Description/Scope: In May 2006, a transportation bond referendum was approved that included \$5 million in improvements to the North 3rd Street corridor.

Current Status: The City Council awarded the construction contract to Sealand Contractors. Kimley-Horn is currently re-designing the section north of the bridge to place the street trees back of sidewalk instead of back of curb. The Contractor has been installing water, sewer, conduit and storm drain improvements between Market Street and Grace Street.

TRANSPORTATION DEMAND MANAGEMENT PROGRAM

Project Description/Scope: The Wilmington Metropolitan Planning Organization (WMPO) is undertaking an effort to re-establish the Transportation Demand Management (TDM) Program.

Current Status: The WMPO held a meeting on October 12th to further discuss the TDM Program with several stakeholders. The meeting brought leaders from the top employers in Brunswick, New Hanover, and Pender Counties for the purpose of re-establishing the TDM program for our area. The WMPO will hold a public "kick-off" event for the TDM Strategic Business Plan at CFCC on November 15th.



AGENDA ITEM 6C:

NCDOT UPDATES

ATTACHMENTS:

• NCDOT PROJECT UPDATE



STATE OF NORTH CAROLINA DEPARTMENT OF TRANSPORTATION

BEVERLY EAVES PERDUE
GOVERNOR

EUGENE A. CONTI, JR.
SECRETARY

November 9, 2011

TIP Projects:

U-3462: Town of Shallotte, SR 1357 (Smith Avenue) extension from West of US 17 Business to NC 130. Under construction and funded by stimulus. **Work Complete**

R-4002: widen SR 1472 (Village Road) from SR 1437 (Old Fayetteville Road)/SR 1435 (South Navassa Road) to east of US 17 Interchange ramps, to a 4-lane divided facility. **Work Complete**

W-5104 – NC 132 (College Road) from US 421 (Carolina Beach Road) to US 117 (Shipyard Blvd.) construct various safety improvements at 10+ intersections.

Estimated Contract Completion Date December 2011

W-5103 – US 421 (Carolina Beach Road) from George Anderson Road to SR 1100 (River Road) construct various safety improvements at 20+ intersections.

Estimated Contract Completion Date July 1, 2012

Memorial Bridge – painting of the Memorial Bridge.

Lane closures are not allowed from Memorial Day to Labor Day (fall/winter time) for the following times: 5:00 AM to 7:00 PM

Lane closures are not allowed from Memorial Day to Labor Day (spring/summer time) for the following times: 6:00 AM to 7:00 PM Monday thru Thursday

Contractor will be allowed to completely close the bridge for the following times:

April 13, 2010 to June 11, 2010 from 7:00 PM to 5:00 AM.

Estimated Contract Completion Date Winter 2011/2012

R-2633 AA & AB: Construction of I-140 (Wilmington Bypass) from US 17 to US 74/76. <u>Availability Date March 29, 2010</u>
<u>Estimated Contract Completion Date July 2013</u> **U-3338 B:** Widening of Kerr Ave. from Randall Parkway to Martin Luther King, Jr. Parkway. Start Date March 2014

U-4434: Independence Blvd. Extension from Randall Parkway to MLK Parkway. Post Year

R-3601 US 17/74/76: Widening across the "causeway", between Leland and Wilmington. Start Date July 2013

R-3432 – **SR 1163** (**Georgetown Road**) extend from SR 1184 (Ocean Isle Beach Road) to NC 179.

Start Date June 2013

R-3324 – **Long Beach Road Extension** construct a 2-lane, 2-way roadway on new location from NC 211 to NC 87.

Start Date of February 2013

R-3434 – SR 1500 (Midway Road) and SR 1401 (Galloway Road) widening Midway Road from NC 211 to US 17 Bypass.

Post Year

R-2633 B: Construction of I-140 (Wilmington Bypass)

R-2633 BA construct I-140 from US 74/76 to SR 1430 (Cedar Hill Road).

Start Date September 2013

R-2633 BB construct I-140 from SR 1430 (Cedar Hill Road) to US 421.

Let Date September 2013

R-5021: NC 211 widening, from NC 87 to SR 1500 (Midway Road). Start Date January 2019

R-4063: widen SR 1472 (Village Road) from SR 1435 (South Navassa Road) to SR 1438 (Lanvale Road).

Military Cutoff Road Extension (U-4751): extending Military Cutoff Road from Market Street to the Wilmington Bypass, with an interchange at the Bypass.

R-3300 Hampstead Bypass: extending from Wilmington Bypass to US 17 north of Hampstead.

Post Year

U-5300: NC 132 (College Road) from SR 1272 (New Center Drive) to SR 2048 (Gordon Road) widen to multi-lanes.

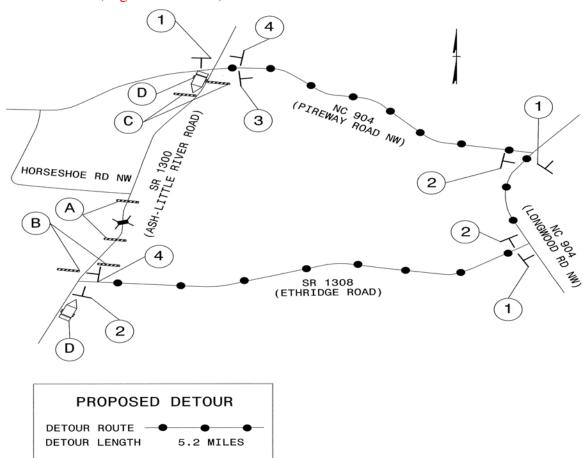
Start Date March 2022

Low Impact Bridge Program:

BD-5103B (Brunswick County) – replace Bridge #77 on SR 1300 (Ash-Little River Road) over Scippeo Creek.

Estimated Contract Completion Date - April 15, 2012

Off-Site Detour – using SR 1311 (Five Bridges Road), SR 1323 (Bearskin Road) & SR 1006 (High House Road)



Resurfacing Projects:

Brunswick County contract:

SR 1500 (**Midway Road**) widen, mill & resurface from NC 211 to US 17 Business. **SR 1401** (**Galloway Road**) widen, mill & resurface from US 17 Business to US 17 Bypass

Work Complete

Brunswick, New Hanover & Pender contract:

NC 904 milling & resurfacing from NC 179 to East/West Second Street at Ocean Isle Beach

SR 1331 (Mill Branch Rd) resurfacing from NC 130 to SR 1335 (Big Neck Rd) **SR 1143 (Brick Landing Rd)** resurfacing from NC 179 to end of system

US 17 Business (Market Street) milling & resurfacing from 0.206 miles south of SR 2251 (Barclay Hills Drive) at CSX RR tracks to 0.223 miles north of US 74 (MLK Parkway) intersection at the end of the curb & gutter

US 17/US 421 milling & resurfacing from 0.091 miles south of US 74/NC 133 intersection at new pavement joint to 0.208 miles north of I-140 overpass at "new" pavement joint

Wilmington Bypass leveling courses, at various locations: @ bridge approaches, @ CSX RR fly-over, & @ low areas around interchange of US 17 and US 17 Bus.

SR 1175 (Kerr Ave.) resurfacing from NC 132 to 0.14 mile south of Randall Pkwy **SR 1402 (Edgewater Club Rd)** resurfacing from SR 1491 (Porter's Neck Rd) to end of system

SR 2127 (**Judges Rd**) resurfacing from US 17 Bus. to SR 2213 (Albemarle Rd) **SR 2219** (**Green Meadows Rd**) resurfacing from US 117 Bus. to SR 2281 (Spicewood St)

SR 1002 (Holly Shelter Rd) mill patch from US 117 to Pender Co. line

US 117 resurfacing from New Hanover County line at Northeast Cape Fear River Bridge to 0.30 mile north of NC 210

NC 53 milling & resurfacing from 0.53 miles west of SR 1400 (North/South Smith Street) to 0.03 miles east of US 117Business in Burgaw

Estimated Contract Completion Date Spring 2012

If you have any questions, please contact Mr. Patrick Riddle: priddle@ncdot.gov